Preface

Space and terrestrial systems are more tightly related then anyone can suspect.

Apart from the obvious cooperation and synergy that must exist between the space and terrestrial components of an integrated infrastructure, another subtended relationship characterizes terrestrial and space activities: the virtuous osmosis of architectures and technologies adopted on Earth to space and vice versa.

It is perhaps more instinctive to expect a from-Earth-to-space osmosis of technologies and architectures and the spin-in as the natural way to go. The capability, instead, of space technologies and related architectures to pour innovations on Earth is amazing and the spin-out from space to Earth is very rewarding and surprising since at least the first Apollo mission!

A consequence of the bidirectional contamination between Earth and space is that actions and choices of Human Beings in the space realm have an impact on Earth. It is a great opportunity, a fascinating challenge but also a very strong responsibility. Selecting the suitable technology for a space system is then much more than finalising a new mission or a service in a cost and operation effective manner. To be more precise, let's say that the measure of effectiveness risks to be inaccurate in terms of predictable and unpredictable effects in the medium and long term.

This book is focused on a roadmap for future space connectivity that moves from awareness and responsibility in the use of the space domain. The above approach makes space indeed a main actor not only in the progress of knowledge and in the recognition of the recently added right of Humanity of "connecting the unconnected", but also in the capability of assuring a satisfactory future to all of us.

Despite the neutrality of technology, that is neither good nor bad by itself but that can become either one according to the use we make of it, the roadmap for future space connectivity is studded with choices on both technologies and architectures that can turn out to be right or wrong for the ambitious goal of a suitable way ahead for Mankind.

Let's be somehow disruptive here in measuring the suitability of technologies and architectures with their success of failure in passing a Glue Tech test of compliance. In fact, a Glue Technology (GT) is a powerful means of integrating various components while effectively maintaining their autonomy. By applying the GT paradigm

to future connectivity infrastructures, the integration between terrestrial, aerial and space components could pave the way for very ambitious goals, including "connecting the connected" in a truly sustainable manner. The GT paradigm is so promising, that a group of experts worldwide created a technical panel of the IEEE Aerospace and Electronic Systems Society (AESS), named "Glue Technologies for Space Systems", whose focus is the conception, design, and application of Glue Technologies in space missions, infrastructures, and services under the sustainability umbrella. The editors and most of the Chapter authors of this book belong to the above AESS panel.

The holistic nature of sustainability makes it not effective to focus on Earth without caring effectively for the surrounding domain (space). Therefore, space sustainability is part of the picture and its implementation contributes to reach the more obvious goal of a green Earth. In the book space sustainability is both an underlying topic for different frameworks and a specific topic in a dedicated chapter. A powerful equation relates the capability of implementing sustainable space systems to the identification - and consequent use - of only Glue Technologies and related architectures. In fact, the horizontal ranges of application realms that a GT guarantees along with its related software-driven architectures offer to the system intrinsic pillars for its sustainable design, implementation and operations along with a good potential for its future recycling or, even better, upcycling. It is not dreamful to envisage in the future a system certification based on the use of only pure Glue Technologies and to expect a standardization activity related to the GT paradigm.

We hope the reader will be captured by the GT concept and its broad range of implications and potentials and that he/she will be stimulated to contribute to the future of space connectivity in a sustainable manner. The book is organized in four parts dedicated to satellite communications technology (Part I), systems and infrastructures (Part II), interplanetary networking (Part III) and new space applications (Part IV). Disruptive technologies, configurations, implications, design guidelines and verticals will guide the reader in the articulated domains of the GT paradigm.

Enjoy the journey...

Trento, Rome, Italy Dresden, Germany February 2023 Riccardo Bassoli Frank H.P. Fitzek Fabrizio Granelli Marina Ruggieri Claudio Sacchi

Acknowledgements

The editors of the book would like to thank the IEEE Aerospace and Electronic Systems Society (AESS) for allowing the vision about "Glue Technologies for Space Systems" become an AESS Technical Panel and for having recognized that vision and panel activities through the "Best Panel of the Year" award for two years in a row. The trust and recognition, in turns, have consolidated the idea of this book and profoundly inspired during its finalization.

R. Bassoli and F. H.P. Fitzek would like to thank Deutsche Telekom for supporting over the last year and for their motivation to work on the topic of 6G and three-dimensional networking. We also thank CeTI team for supporting R. Bassoli and F. H.P. Fitzek. CeTI is funded by the German Research Foundation (DFG, Deutsche Forschungsgemeinschaft) as part of Germany's Excellence Strategy—EXC 2050/1—Project ID 390696704—Cluster of Excellence "Centre for Tactile Internet with Human-in-the-Loop" (CeTI) of the Technische Universität Dresden. R. Bassoli and F. H.P. Fitzek also acknowledge the financial support by the Federal Ministry of Education and Research of Germany in the programme of "Souverän. Digital. Vernetzt.". Joint project 6G-life, project identification number: 16KISK001K.

Contents

Acr	Acronyms xxi			
Par	Part I Satellite Communication Technology			
1	Millin	neter W	aves and High-Throughput Satellites: the New	
	Front	ier Towa	ard Terabit Connectivity in the Sky	3
	Ernest	tina Cian	ca, Marina Ruggieri, Alessandro Guidotti, Tommaso	
	Rossi		gia Parca	
	1.1	Enhanc	ed system flexibility and reconfigurability	4
		1.1.1	Software Defined Networking	5
		1.1.2	SDN-enabling payloads	7
	1.2	-	m and Dynamic Spectrum Access	9
		1.2.1	Current and planned allocations	9
		1.2.2	Dynamic Spectrum Access	11
	1.3	-	-level capacity improvement	13
		1.3.1	Multi User-MIMO	13
		1.3.2	Beam-Hopping	22
	1.4	Air Inte	prfaces	25
		1.4.1	Novel Waveforms	26
		1.4.2	Adaptive Modulation and Coding	26
		1.4.3	Air Interfaces for HTS in high mobility scenarios	27
		1.4.4	Impact of HW impairments	28
	1.5		Link evolution to support	29
		1.5.1	Smart Gateway Deployment and on-ground architecture .	29
		1.5.2	Feeder link MIMO	30
	1.6	-	ng/planned mission/services and mega-constellations	32
	1.7		marks	35
	Refere	ences		35
	Refere	ences		35

Contents

2			Satellite in 5G and Beyond	43			
	2.1		ese, Fabio Patrone and Alessandro Guidotti errestrial Networks standardization	44			
	2.1	2.1.1	3GPP Release 17: the first 5G NTN-based standard	44 45			
		2.1.1	NTN Radio Access Network	43 46			
		2.1.2	5G-Advanced	40 56			
	2.2			50 57			
	2.2		es	57 59			
	2.5	2.3.1	Architectures	59 60			
		2.3.1	User segment	60			
		2.3.2	Space segment	61			
	2.4		Ground segment	62			
	2.4 2.5		ch and development activities	65			
				66			
				66			
	Refer	ences		00			
3	Futu	ristic Sa	tellite Scenarios in 6G	71			
	Justin	ne Cris B	orromeo, Koteswararao Kondepu, Mauro De Sanctis,				
			ighi, Riccardo Bassoli, Frank H.P. Fitzek				
	3.1		of 6G and Non-Terrestrial Networks	72			
	3.2	Archite	ectural Perspectives of 3D Network in 6G	73			
		3.2.1	3D Network Platforms and Frequency Bands	73			
		3.2.2	Proposed Implementation	75			
	3.3	Localis	sation and RF Sensing in Satellite Networks	77			
		3.3.1	Satellite Network-Based Localisation	77			
		3.3.2	Satellite Network-Based RF Sensing	78			
	3.4	Design	Parameters	79			
		3.4.1	UAV-based implementation of relay protocol in 3D	70			
		2 4 2	Networks	79			
	D	3.4.2	UAV-based implementation of Radio Unit in 3D Networks				
				86			
	Refer	ences		86			
4	Ouar	ntum Sat	tellite Communications	91			
		onai Biswas, Riccardo Bassoli, Janis Nötzel, Christian Deppe, Holger					
		Boche and Frank H.P. Fitzek					
	4.1	Introdu	lction	91			
	4.2		ction to Quantum Communications	92			
		4.2.1	Superposition	93			
		4.2.2	Multiple Qubits and Entanglement	93			
		4.2.3	Bloch Sphere	94			
		4.2.4	Quantum Computing Gates	94			
		4.2.5	2 Qubit and Multi-Qubit Gates	95			
		4.2.6	Bell State Measurement	96			
		4.2.7	Entanglement Swapping	96			
		4.2.8	Measurement	97			

х

Contents

	4.2.9	Nondemolition Measurement
4.3	State of	the art in the Quantum Satellite Communications
	4.3.1	Quantum Key Distribution98
	4.3.2	Entanglement Distribution
	4.3.3	Entanglement Based QKD 100
4.4	Why Sa	tellite-Based Quantum Communication
4.5	Recent '	Trends in Quantum Satellite Communications
	4.5.1	Satellite-to-Ground Communication
	4.5.2	Entanglement with Multiple Satellite Links
	4.5.3	Continuous Variable Entanglement Distribution 103
	4.5.4	Quantum Information Transfer Through Free Space 104
	4.5.5	Breakthrough in Quantum Satellite Communications
		Around 2017 105
	4.5.6	Developments Towards a Global Network
	4.5.7	Secured Quantum Entanglement-Based Cryptography
		Demonstration Using Satellites
	4.5.8	Moving Boundaries from Lab to Real World
	4.5.9	An Overview of QKD experiments on-orbit over the years 107
4.6	Final Re	emarks
4.7	Current	Limitations in Quantum Satellite Communications 108
4.8	Future V	Works in Quantum Satellite Communications
References		
Refere	ences	

Part II Systems and Infrastructures

5	Grou	nd and S	Space Hardware for Interplanetary Communication	
	Netwo	orks		
	Paolo Tortora, Dario Modenini, Marco Zannoni, Edoardo Gramigna,			
	Eliseo	Strollo,	Andrea Togni, Enrico Paolini, Lorenzo Valentini, Oreste	
	Coccie	olillo and	l Lorenzo Simone	
	5.1	Introdu	ction	
	5.2	Ground	infrastructure for Interplanetary Communication Network 116	
		5.2.1	Deep Space Antenna architecture	
		5.2.2	Uplink and Downlink Chains	
		5.2.3	DSN capabilities	
		5.2.4	ESTRACK capabilities 121	
	5.3	On-boa	rd equipment for Interplanetary Communication Networks 122	
		5.3.1	S/C TT&C Transponders 122	
		5.3.2	S/C solid state vs travelling wave tube amplifiers 124	
		5.3.3	High- Medium and Low gain antennas	
	5.4	Direct H	Earth-to-deep space RF links vs multi-hop links	
		5.4.1	Typical performances and limitations of a direct link 127	
		5.4.2	Data Relay Architectures	
		5.4.3	Multi-hop links advantages and architectures	

xi

	5.5Guidelines for system Resources allocation1375.5.1Hardware resources for a traditional single-hop RF link1375.5.2Hardware resources for a relay satellite1385.5.3Technology roadmap1415.6Conclusions142References143References143
6	End-to-end Space System: Engineering Considerations151Kar-Ming Cheung16.1Introduction6.2Statistical Nature of Onboard Data Generation6.3Statistical Nature of Communication Link6.4Link Optimization, Reliability, and Margin Policy6.4.1Review of Link Analysis Techniques6.4.2ARQ Links for Reliable Communications and its Statistical Characterization
	6.5Concluding Remarks178References180References180
7	Intelligent Space Communication Networks183Mario Marchese, Simone Morosi and Fabio Patrone17.1Introduction1837.2AI improvements in satellite networks1847.3Communication resource allocation1857.4Security1887.5Orbital Edge Computing (OEC)1907.6Remote Sensing1907.7Space-Air-Ground Integrated Network1917.8Satellite Operations192References193References193
8	Technologies and Infrastructures for a Sustainable Space 197 Ernestina Cianca, Simone Morosi and Marina Ruggieri 8.1 Space Sustainability: the Problem 197 8.2 Space Debris Mitigation/Removal 198 8.3 Sustainable-by-Design approach: enabling technology 201 8.3.1 Concept of Sustainability: Federated Satellite Systems 204 8.3.3 BW/FW Compatibility: Joint Communication and Sensing205 8.3.4 8.3.4 Ally Technologies 206 8.3.5 Very High-Speed Inter-Satellite/Inter-Layer Links 208
	8.4 Conclusions
	References

xii

Con	tents		xiii
	Refer	ences	. 209
Par	t III I	nterplanetary Networking	
9	Sisay	varization in Satellite and Interplanetary networks Tadesse Arzo, Riccardo Bassoli, Michael Devetsikiotis, Fabrizio elli and Frank H.P. Fitzek	217
	9.1 9.2	Introduction	. 217
		Space Exploration9.2.1Cloud, Edge, and Fog Computing	
		 9.2.2 Network Coverage, Network Softwarization, and Network Automation	
	9.3	9.2.4 Artificial Intelligence for Space Applications Network Softwarization and In-network intelligence for	
		Teleoperation, Telerobotic and Telepresence in Massive SpaceExploration9.3.1Teleoperation	
		9.3.1 Telerobetic 9.3.2 Telerobotic 9.3.3 Telepresence	. 233
	9.4	9.3.4 Augmented Telerobotic	. 234 . 235
		ences	
10		aterrestrial Radio Access Network: the Road to Broadband nectivity on Mars	245
	Stefa	no Bonafini, Claudio Sacchi, Fabrizio Granelli, Koteswararao epu, Riccardo Bassoli and Frank H.P. Fitzek	
	10.1 10.2	Introduction The current (and near future) picture of Martian surface	. 245
	10.3	connectivity Martian communications supported by sky connections	
	10.4	LTE connections operating on the Mars soil: would they be practicable?	
	10.5 10.6	Advanced solutions based on 3D NTN and C-RAN	. 255
		ences	

Part IV New Space Applications

11		ration between Communication, Navigation, and Sensing 261
	Cosim	o Stallo, Henno Bookmap, Daniele Cretoni and Martina Cappa
	11.1	Introduction: from Earth to Space applications
	11.2	Integrated Communication, Navigation and Sensing Systems for
		Space: Moon Case study
		11.2.1 Lunar Communication System Architecture
		11.2.2 Lunar Radio Navigation System Architecture
	11.3	Orbit Determination Techniques for Lunar Satellite Navigation 268
	11.4	Tracking from Earth or from Earth Orbit
	11.5	Satellite Laser Ranging
	11.6	Very long baseline interferometry 271
	11.7	High sensitivity Spaceborn receiver
	11.8	Multiple Spacecraft Per Antenna approach in TT&C design 273
	11.9	Tracking from Moon or from the Moon Orbit
		11.9.1 Orbit Determination candidate configurations and
		baseline concept introduction
	11.10	Lunar Navigation ODTS System Architecture Baseline
		Conclusions
	Refere	nces
	Refere	nces
12		nternet-of-Things, the Internet of Remote Things, and the
		owards the Internet of Space Things 293
		io Granelli, Claudio Sacchi, Marco Centenaro, Cristina Costa
	12.1	Introduction
	12.2	3GPP Non-Terrestrial Networks for the IoT
		12.2.1 Innovations of the Latest 3GPP Releases
		12.2.2 Innovation projects
	12.3	LPWAN for IoT
	12.4	Open Challenges towards the Internet of Space Things
		12.4.1 Independent LEO satellites for IoRT/IoST 303
		12.4.2 Physical Layer
		12.4.3 Medium Access
		12.4.4 Network and higher layers
		12.4.5 Edge computing 308
	12.5	Conclusions
	Refere	nces
	Refere	nces
Ind	ex	

xiv

Sisay Tadesse Arzo University of New Mexico, Albuquerque, USA e-mail: sarzo@unm.edu

Riccardo Bassoli Deutsche Telekom Chair of Communication Networks, Technische Universität Dresden, 01187, Dresden, Germany, Centre for Tactile Internet with Human-in-the-Loop (CeTI), e-mail: riccardo.bassoli@tu-dresden.de

Sonai Biswas Deutsche Telekom Chair of Communication Networks, Technische Universität Dresden, 01187, Dresden, Germany, e-mail: sonai.biswas@tu-dresden.de

Stefano Bonafini University of Trento, Department of Information Engineering and Computer Sciencen(DISI), Trento 38213, Italy e-mail: stefano.bonafini@unitn.it

Holger Boche Department of Electrical and Computer Engineering, Technische Universität Munchen, Munchen, Germany, e-mail: boche@tum.de

Henno Bookmap Telespazio, Darmstadt, Germany, e-mail: boomkamp@telespazio.de

Justine Cris Borromeo Scuola Universitaria Superiore di Sant'Anna, Pisa, Italy, e-mail: justinecris.borromeo@santannapisa.it

Martina Cappa Ranstad Italia, Roma, Italy, e-mail: martina.cappa-Somministrato@ thalesaleniaspace.com

Kar-Ming Cheung Jet Propulsion Lab, California Institute of Technology, Pasadena, CA, e-mail:

kar-ming.cheung@jpl.nasa.gov

Ernestina Cianca University of Rome "Tor Vergata", Via Cracovia 50, 00133, Rome, Italy, e-mail: cianca@ing.uniroma2.it

Oreste Cocciolillo Radio-Communication & TTC Products, Thales Alenia Space Italia, Rome, Italy, e-mail: oreste.cocciolillo@thalesaleniaspace.com

Daniele Cretoni Thales Alenia Space Italia, Rome, Italy, e-mail: daniele.cretoni@ thalesaleniaspace.com

Christian Deppe Department of Electrical and Computer Engineering, Technische Universität Munchen, Munchen, Germany, e-mail: christian.deppe@tum.de

Mauro De Sanctis University of Rome "Tor Vergata", Via Cracovia 50, 00133, Rome, Italy, e-mail: mauro.de.sanctis@uniroma2.it

Michael Devetsikiotis University of New Mexico (UNM), Albuquerque, NM, e-mail: mdevets@unm.edu

Frank H.P. Fitzek Deutsche Telekom Chair of Communication Networks, Technische Universität Dresden, Dresden, Germany, Centre for Tactile Internet with Human-in-the-Loop (CeTI), Dresden, Germany, e-mail: frank.fitzek@tu-dresden.de

Edoardo Gramigna Department of Industrial Engineering, Alma Mater Studiorum - Università di Bologna, Forlì, Italy, e-mail: edoardo.gramigna@unibo.it

Fabrizio Granelli University of Trento, Department of Information Engineering and Computer Sciencen(DISI), Trento 38213, Italy e-mail: fabrizio.granelli@unitn.it

Alessandro Guidotti Consorzio Nazionale Interuniversitario per le Telecomunicazioni (CNIT), University of Bologna, Bologna, Italy, e-mail: a.guidotti@unibo.it

Koteswararao Kondepu

Department of Computer Science and Engineering Indian Institute of Technology Dharward, WALMI Campus, PB Road, near High Court, Karnataka 580011, India, e-mail: k.kondepu@iitdh.ac.in

Mario Marchese

Dipartimento di ingegneria navale, elettrica, elettronica e delle telecomunicazioni (DITEN), University of Genova, Genova, Italy, e-mail:

xvi

mario.marchese@unige.it

Dario Modenini

Department of Industrial Engineering, Interdepartmental Center for Industrial Research in Aerospace, Alma Mater Studiorum - Università di Bologna, Forlì, Italy, e-mail: dario.modenini@unibo.it

Simone Morosi Università di Firenze, Firenze, Italy, e-mail: simone.morosi@unifi.it

Janis Nötzle

Department of Electrical and Computer Engineering, Technische Universität Munchen, Munchen, Germany, e-mail: janis.noetzle@tum.de

Enrico Paolini

Department of Electrical, Electronic and Information Engineering "Guglielmo Marconi", Interdepartmental Center for Industrial Research in Aerospace, Cesena, Italy, e-mail: e.paolini@unibo.it

Giorgia Parca

Agenzia Spaziale Italiana (ASI), Rome, Italy, e-mail: giorgia.parca@asi.it

Fabio Patrone

Dipartimento di ingegneria navale, elettrica, elettronica e delle telecomunicazioni (DITEN), University of Genova, Genova, Italy, e-mail: f.patrone@edu.unige.it

Tommaso Rossi University of Rome "Tor Vergata", Via Cracovia 50, 00133, Rome, Italy, e-mail:

tommaso.rossi@uniroma2.it

Marina Ruggieri University of Rome "Tor Vergata", Via Cracovia 50, 00133, Rome, Italy, e-mail:

ruggieri@uniroma2.it

Claudio Sacchi

University of Trento, Department of Information Engineering and Computer Sciencen(DISI), Trento 38213, Italye-mail: claudio.sacchi@unitn.it

Lorenzo Simone Processing, Navigation and Power Products, e-mail: lorenzo.simone@ thalesaleniaspace.com

Cosimo Stallo Thales Alenia Space, Domain of Observation and Navigation Italy, e-mail: cosimo.stallo@thalesaleniaspace.com

Eliseo Strollo

Department of Industrial Engineering, Alma Mater Studiorum - Università di Bologna, Forlì, Italy, e-mail: eliseo.strollo2@unibo.it

Andrea Togni

Department of Industrial Engineering, Alma Mater Studiorum - Università di

Bologna, Forlì, Italy, e-mail: andrea.togni3@unibo.it

Paolo Tortora

Department of Industrial Engineering, Interdepartmental Center for Industrial Research in Aerospace, Alma Mater Studiorum - Università di Bologna, Forlì, Italy, e-mail: paolo.tortora@unibo.it

Luca Valcarenghi Scuola Universitaria Superiore di Sant'Anna, Pisa, Italy, e-mail: luca.valcarenghi@santannapisa.it

Lorenzo Valentini

Department of Electrical, Electronic and Information Engineering "Guglielmo Marconi", Cesena, Italy, e-mail: lorenzo.valentini13@unibo.it

Marco Zannoni

Department of Industrial Engineering, Interdepartmental Center for Industrial Research in Aerospace, Alma Mater Studiorum - Università di Bologna, Forlì, Italy, e-mail: m.zannoni@unibo.it

xviii

Acronyms

3GPP 3rd Generation Partnership Project

ACM Adaptive Coding and Modulation ACT Adaptive Coding Transmission ADC Analog-to-Digital Converter AEHF Advanced Extreme High Frequency AFC Analog Fountain Code AHM Active Hydrogen Maser AI Artificial Intelligence ALOS Advanced Land Observing Satellite AoD Age of Data API Application Programming Interface ARMA Auto-Regressive Moving Average ARTES Advanced Research in Telecommunications Systems ASI Italian Space Agency

BH Beam Hopping
BHC Beam Hopping Cycle
BHTC Beam Hopping Transmission Channel
BHTP Beam Hopping Time Plan
BSM Bell State Measurement
BSS Broadcasting Satellite Service
BW-Comp Backward Compatibility
BWG Beam Waveguide

CA Carrier Aggregation CDM Code Division Multiplexing CDMA Code Division Multiple Access CEPT European Conference of Postal and Telecommunications Administrations CF-MIMO Cell-Free Multiple Input Multiple Output CHAMP Challenging Minisatellite Payload CIR Carrier-to-Interference

CN0 Carrier-to- Noise Ratio

CNN Convolutional Neural Network

COMPASS Combined Observational Methods for Positional Awareness in the Solar System

CP Control Plane

CPRI Common Public Radio Interface

CRAN Cloud Radio Access Network

CRT Contention Resolution Timer

CSI Channel State Information

CSTD Concurrent Spatial and Time Division

CT Core network & Terminals

CV Continuous Variable

DAC Digital-to-Analog Converter

DAS Distributed Antenna System

DC Dual-Connectivity

DC Direct Current

DCU Digital Channelizer Unit

DD Delay-Doppler

DL Deep Learning

DRL Deep Reinforcement Learning

DROM Data Relay for Moon

DS Deep Space

DSA Dynamic Spectrum Access

DSA Deep Space Antenna

DSN Deep Space Network

DSRSS Deep Space Relay Satellite System

DSS Deep Space Station

DSS Distributed Satellite System

DSSS Direct Sequence Spread Spectrum

DST Deep Space Transponder

DT Dwell Time

DTE Direct to Earth

DTP Digital Transparent Processor

EDRSS European Data Relay Satellite System EDSN ESA Deep Space Network EGS Earth Ground Segment EHF Extremely High Frequency EIRP Effective Isotropic Radiated Power ELFO Elliptical Lunar Frozen Orbits eNodeB Extended Node B EOL End Of Life EOORT Earth-Orbiting Optical Communication Relay Transceiver

xxii

ESA European Space Agency ESIM Earth Station In Motion ESTEC European Space Research and Technology Centre ESTRACK ESA Tracking Station Network

FCN Fully Convolutional Network FDD Frequency Division Duplexing FER Frame Error Rate FFR Full Frequency Reuse FHSS Frequency Hopping Spread Spectrum FR Frequency Range FS Fixed Service FSO Free-Space Optics FSS Fixed Satellite Service FSS Federated Satellite System FW-Comp Forward Compatibility

GaAs Gallium Arsenide GaN Gallium Nitride GEO Geostationary Earth Orbit gNB-CU gNB Centralised Unit gNB-DU gNB Distributed Unit GNSS Global Navigation Satellite System GOCE Gravity Field and Steady-State Ocean Circulation Explorer GRACE Gravity Recovery and Climate Experiment GSFC Goddard Space Flight Center GSO Geosynchronous Satellite Orbit GW Gateway

H/W Hardware
HAPS High Altitude Platform
HARQ Hybrid Automatic Repeat reQuest
HEMT High Electron Mobility Transistors
HEO High Elliptical Orbit
HGA High Gain Antenna
HiRISE High Resolution Imaging Science Experiment
HPA High-Power Amplifier
HTS High Throughput Satellite
HydRON High Throughput Optical Network

IAB Integrated Access and BackhaulICI Inter-Carrier InterferenceICT Information and Communication TechnologiesIF Intermediate FrequencyILRS International Laser Ranging ServiceINS Inertial Navigation

IOAG Interagency Operations Advisory Group IoRT Internet of Remote Things IoT Internet of Things **IP** Internet Protocol ISFFT Inverse Simplistic Fast Fourier Transform ISI Intersymbol Interference ISL Inter-Satellite Link ISS International Space Station ITU International Telecommunications Union JCS Joint Communication and Sensing Systems JDRS Japanese Optical Data Relay System JPL Jet Propulsion Laboratory kNN k-Nearest Neighbours KPI Key Performance Indicator LCAWG Lunar Communications Architecture Working Group LCNS Lunar Communication and Navigation Service LCRD Laser Communications Relay Demonstration LEO Low Earth Orbit LFO Lunar Frozen Orbit LGA Low Gain Antenna LIDAR Light Detection and Ranging LLCD Lunar Laser Communication Demonstration LLO Low Lunar Orbit LLR Lunar Laser Ranging LMO Low Mars Orbit LNA Low Noise Amplifier LOLA Lunar Orbiter Laser Altimeter LOS Line Of Sight LPWAN Low-Power Wide-Area Network LRD Long-Range-Dependence LRNS Lunar Radio Navigation System LRO Lunar Reconnaissance Orbiter LSS Lunar Space Segment LSTM Long Short-Term Memory LT Luby Transform LTE Long Term Evolution LUCAS Laser Utilizing CommunicAtion System LuGRE Lunar GNSS Receiver Experiment LUS Lunar User Segment MAC Medium Access Control layer

MAC Medium Access Control Ia MarCO MarsCubeOne MC Multi-Connectivity

xxiv

MEO Medium Earth Orbit MER Mars Exploration Rovers MESFET MEtal-Semiconductor Field-Effect Transistor MF Matched Filter MGA Medium Gain Antenna MIMC Monolithic Microwave Integrated Circuit MIMO Multiple Input Multiple Output MIT Massachusetts Institute of Technology ML Machine Learning MMIC Monolithic Microwave Integrated Circuit MMS Magnetospheric Multiscale MMSE Minimum Mean Square Error mmWave millimiter waves ModCod Modulation and Coding MPA Medium Power Amplifiers MPC Minimum Power Constraint MRO Mars Reconnaissance Orbiter MSL Mars Science Laboratory MSPA Multiple Spacecraft Per Antenna MSS Moon Surface Segment MSS Mobile Satellite Service MT Mobile Termination

NB-IoT Narrowband IoT NCC Network Control Center NEO Near-Earth Objects NFV Network Function Virtualization NGC Next Generation Core network NGSO Non-Geosynchronous Satellite Orbit NLOS Non Line Of Sight NN Neural Network NR New Radio NTN Non-Terrestrial Network

O-RAN Open Radio Access Network OAI Open Air Interface OBBF On-Board Beamforming OBP On-Board Processor OBPU On-Board Processing Unit ODTS Orbit Determination and Timing Synchronisation OEC Orbital Edge Computing OFDM Orthogonal Frequency Division Multiplexing OGBF On-Ground Beamforming OOBE Out-Of-Band Emissions OTFS Orthogonal Time Frequency Space PA Pilot Aided PAC Per Antenna Constraint PAE Power-Added Efficiency PAPR Peak-to-Average Power Ratio PDCP Packet Data Convergence Protocol layer PER Packet Error Rate PHY Physical layer PIMT Propagation Impairment Mitigation Techniques PLMN Public Land Mobile Network PMD Post-Mission Disposal PNT Position Navigation and Timing PPP Precise Point Positioning PU Primary User PVT Position Velocity and Time

QBER Quantum Bit Error Rate QKD Quantum Key Distribution QND Quantum Nondemolition QoS Quality of Service

RA Random Access RAN Radio Access Network RF Radio Frequency RIS Reflecting Intelligent Surfaces RL Reinforcement Learning RLC Radio Link Control layer RLM Return Link Message RMS Root Mean Square RN Relay Node RNN Recursive Neural Network RPAS Remotely Piloted Aircraft Systems RRM Radio Resource Management RSE Radio Science Experiment

S/C Spacecraft SAE Society of Automotive Engineers SAGIN Space-Aerial-Ground Integrated Network SAR Search and Rescue SatCom Satellite Communications SCaN Space Communications and Navigation ScyLight SeCure and Laser communication technology SD Software Defined SDAP Service Data Application Protocol SdE Sustainability design Efficiency SDM Space Debris Mitigation SDN Software Defined Network

xxvi

SDP Software Defined Payload SDR Software Defined Radio SEP Sun-Earth-Probe SFFT Simplistic Fast Fourier Transform SFGC Space Frequency Coordination Group SFU Solar Flux Unit SGD Smart Gateway Diversity SI Study Item SINR Signal-to-Interference-plus-Noise Ratio SISE Signal In Space Signal Error SISO Single Input Single Output SNR Signal-to-Noise Ratio SoL Safety of Life SOOP Signals Of OPportunity SPC Sum Power Constraint SRI Satellite Radio Interface SS Subsystem SSA Space Situational Awareness SSPA Solid State Power Amplifier SSR Space Sustainability Rating SST Space Surveillance and Tracking STIN Satellite-Terrestrial Integrated Network STK Software Systems Tool Kit SU Secondary User SubyD Sustainability-by-Design SVM Support Vector Machine SWE Space Weather

TA Timing Advance TC Telecommand TDRS Tracking and Data Relay Satellites TDRSS Tracking and Data Relay Satellites System TF Time-Frequency TM Telemetry TN Terrestrial Network TSG Technical Specification Group TT&C Tracking, Telemetry & Command TTFF Time To First Fix TWT Travelling Wave Tube TWTA Travelling Wave Tube TWTA Travelling-Wave Tube Amplifier TX Transmission TZD Troposphere Zenith Delay

UAS Unmanned Aerial System UAV Unmanned Aerial Vechile

UE User Equipment UHF Ultra High Frequency UL-PC Uplink Power Control UP User Plane UTC Coordinated Universal Time

VHTS Very High Throughput Satellite VLBI Very Long Baseline Interferometry VLMO Very Low Mars Orbit VNF Virtual Network Function VSAT Very Small Aperture Terminal

WI Work Item WLAN Wireless Local Area Network

ZF Zero Forcing

xxviii

Part I Satellite Communication Technology

Chapter 8 Technologies and Infrastructures for a Sustainable Space

Ernestina Cianca, Simone Morosi and Marina Ruggieri

Abstract The space is going to become an unsafe place to operate. The amount of active and passive space objects (satellites and debris) that are concentrated in some orbits represents a treat. In such a crowded environment, spectrum management becomes more complex and the probability to operate with high level of interference increases. It is becoming more and more clear that actions are needed to make the space more sustainable. Much of the effort is nowadays in reducing the risk associated to the already produced "space junks". This chapter outlines the need to design future missions through a common sustainability-prone strategy that aim to stop producing further pollution. The chapter describes the proposed strategy and key technologies to enable it

8.1 Space Sustainability: the Problem

The room the sustainability concept is gaining in the design of space systems, missions and infrastructures is encouraging [1]-[9].

Until a few years ago, the progress in activities related to the space domain was mainly measured in terms of conquering destinations (planets, stars), creating larger infrastructures (for example, mega-constellations), assuring longer manned stay in the International Space Station (ISS), conceiving more and more innovative services to be provided from space, etc.

All the above matter is certainly very important and it represents in different ways a progress for Humanity. However, in the meantime, the priorities for assuring a

Simone Morosi

Ernestina Cianca, Marina Ruggieri

Dept. of Electronic Engineering/Interdepartmental Center CTIF, University of Rome "Tor Vergata", via del Politecnico 1, 00133 Rome, e-mail: cianca@ing.uniroma2.it,ruggieri@uniroma2.it

University of Florenze, Address of Institute e-mail: simone.morosi@unifi.it

decent future to Humanity were rapidly changing or, to be more precise, priorities that should have been dealt with efficiently and effectively long time ago were knocking hard at Humanity's door to be considered with the proper attention.

In the above frame, space-related activities seemed for some years out of the loop of the revolutionary change in Humanity's priorities: the knowledge to be rapidly acquired is clearly becoming how to survive to the effects of ignoring sustainability for too long.

The recent recognition from some of the space key-players that sustainability is also a matter to be considered in the development of infrastructures and services is an important step forward [4], [6], [8]. In fact, sustainability has an intrinsic holistic nature that needs attention not only on Earth but also in the whole space Earth is a small part of [3].

To give some numbers of the *problem*: together with active satellites, there are currently an estimated 330 million pieces of space debris, including 36,500 objects bigger than 10cm, such as old satellites, spent rocket bodies and even tools dropped by astronauts orbiting around Earth. This crowded situation poses several challenges such as:

- interference to astronomical observations;
- radio frequency interference to other communication systems and challenging spectrum management;
- challenges in space operations by shrinking the margin of error for maintaining separation between satellites;
- high probability of collisions, further increasing the debris.

Space soon will become an unsafe place to operate.

Caring for sustainability of the space environment implies the following actions:

- cleaning space from the junk produced by past (and most of the current) activities;
- stop polluting through a common sustainability-prone strategy for future activities.

In the following sections of the Chapter both the cleaning and the stop-polluting actions will be discussed, highlighting the current and envisaged status of their implementation and the related challenges.

Authors' aim is also to stimulate thoughts, new ideas and innovative solutions from the readers, because sustainability is not a matter of a few, but the biggest challenges ever in the history of Mankind.

8.2 Space Debris Mitigation/Removal

With more than 300 million fragments populating the orbits around Earth and about 5000 defunct satellites and large abandoned objects, space debris has become one of the most severe threats to a sustainable access to space for humanity in the next

198

8 Technologies and Infrastructures for a Sustainable Space

future [10]. Moreover, the density of debris in space is growing with an exponential trend as depicted by Fig. 8.1 [11].

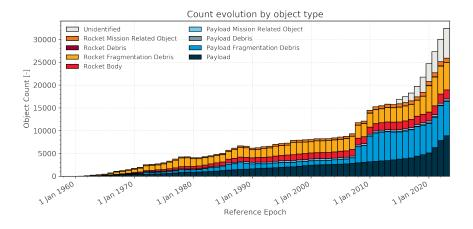


Fig. 8.1: Space Debris growing trend, courtesy of ESA, Space Environment Statistics updated to Aug.2022

All these "space bullets" are travelling at relative speeds of several kilo-meters per second and they are wondering uncontrolled, risking to collide with other operational satellites. This gives an idea on how unsustainable risky space activities are: if the satellites launched in orbit are not quickly disposed at the end of their mission, the possibility of chain collisions first predicted in the 1970s by NASA scientists that could possibly jeopardize the satellite classes around the Earth, could become real.

Current disposal practices have shown to be insufficient: many studies prove that a removal efficiency of at least 90%, in cooperation with dedicated Active Debris Removal missions is the minimum viable to keep the debris population at a steady value but the current success rate is still very far from that value, being around 50%.

The main strategies for Space Debris Mitigation/Removal are:

- SSA and Collision Avoidance;
- Space Debris Removal Techniques.

Space Situational Awareness (SSA) refers to the knowledge of the space environment, including location and function of space objects and space weather phenomena. SSA is generally understood as covering three main areas:

- Space Surveillance and Tracking (SST) of man-made objects;
- Space Weather (SWE) monitoring and forecast;
- Near-Earth Objects (NEO) monitoring (only natural space objects).

Particularly, an SST system is a network of ground-based and space-based sensors capable of surveying and tracking space objects, together with processing capabilities

aiming to provide data, information and services on space objects that orbit around the Earth. As a result the SST Systems are the basis for the implementation of suitable Spacecraft collision avoidance strategies, namely to provide risk assessment of collision between spacecraft or between spacecraft and space debris by minimizing the chance of orbiting spacecraft inadvertently colliding with other orbiting objects.

The most common subject of spacecraft collision avoidance research and development is for human-made satellites in geocentric orbits. The subject includes procedures designed to prevent the accumulation of space debris in orbit, analytical methods for predicting likely collisions, and avoidance procedures to maneuver offending spacecraft away from danger.

The removal of space debris from highly crowded orbits can be done according to the following techniques:

- de-orbiting, i.e. the forced reentry of a space object into the Earth's atmosphere usually via a propulsion system at the End of Life (EOL);
- reducing the orbital lifetime by accelerating the natural decay of spacecraft;
- moving the space object is less populated "disposal" orbits at the EOL;
- · active removal of space debris.

It must be outlined that the implementation of dedicated Post-Mission Disposal (PMD) technologies is still seen by many operators and officials as a burden for space industry's competitiveness [12]-[13]. In LEO, where the removal manoeuvre is often more complicated than in GEO and the commercial exploitation of the orbits has just begun, the average level of adherence to PMD regulations and guidelines in terms of PMD manoeuvre has been about 45% over the past 10 years.

In GEO, where there is a commercial interest in removing the satellites from its operational slots, in order to replace them with the new and more performing satellite the average level of adherence to PMD regulations and guidelines in terms of PMD manoeuvre has been of about 65% over the last 10 years. Above statistics are shown in Figure 8.2.

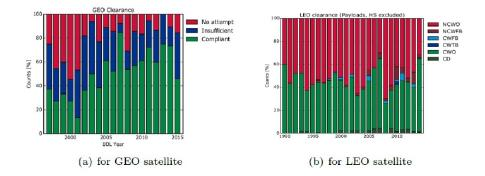


Fig. 8.2: Adherence to PMD regulations in terms of PMD manoeuvre.

200

Current solutions for implementing SDM requirements rely mostly on the propulsive system already on-board the satellites for performing station-keeping manoeuvres. However this solution has shown a lower rate of success in implementing decommissioning manoeuvres.

Active in-orbit debris removal would require some kind of space vehicle dedicated to this purpose. As a matter of fact, the cost of such a vehicle could be very high. Some studies have estimated a cost of 15 million for each piece of debris in LEO removed, not counting the cost of developing an orbital maneuvering vehicle. Also the use of tethers have been considered for deorbit large objects, but the cost would be high in any case.

Other active removal schemes for small debris are:

- "debris sweepers" such as large foam balls or braking foils;
- ground- or space-based laser evaporation of debris surface material;

All of the proposed techniques are expensive and technically daunting. Yet it is becoming increasingly clear that this will be a necessary component of space sustainability.

8.3 Sustainable-by-Design approach: enabling technology

8.3.1 Concept of Sustainability by Design

Awareness about the space sustainability matter should translate into a focused set of actions during the conceivement, design, deployment and management of any new system, infrastructure, mission or service. If sustainability becomes a goal only in an advanced stage of development effectiveness of any action will be much lower.

Some of the readers might remember the dawn of security requirements in information systems. Caring about security needs in an advanced stage of the development was often bringing unsatisfactory results and exposing the system to risks. The criticality was increased when systems or infrastructures were integrating nonhomogeneous components (for instance, terrestrial, aerial and satellite portions). If we compare the integrated system or infrastructure to a patchwork blanket, inter-patch stitching is often the most critical for the blanket lifetime. A successful approach in the design of a system or infrastructure, particularly if integrated, should then take security into account from the very beginning of the conceivement to guarantee a lasting resilience.

Sustainability has a similar impact as security in both the behaviour of the system or infrastructure and its resilience capability in time, particularly if the system or infrastructure is integrated (e.g. [14]). The sooner the sustainability requirements are in the loop, the better the system or infrastructure will perform over time and under both predictable and unpredictable circumstances.

Sustainability-by-Design (SubyD) is the approach that moves from sustainability requirements at the very beginning of the design phase and, even better, during the

conceivement stage. A sustainable space system takes into account what is already available in space in order to both reduce/simplify harware and upcycle existing infrastructures. This capability allows the system or infrastructure under design a backward compatibility (BW-Comp), that is feasible when a SubyD approach is used, while it becomes quite complicate and very costly when the sustainability requirements are not in an early phase of the design chain.

Furthermore, the system under design has also to look strategically at the future and, thus, it has to be prone to be used by systems that will be in space later. This capability allows the system under design a forward compatibility (FW-Comp), that makes sense if a SubyD approach is used not only by the system under design but also by most or, in a long term vision, all systems to be deployed in space.

Both BW-Comp and FW-Comp imply that each system is a block of a multicomponent integrated infrastructucture that evolves in the time domain.

As highlighted in the comparison with security requirements, sustainability requirements become more critical in an integrated infrastructure. On the other hand, the integrated infrastructure is the means to implement both BW-Comp and FW-Comp. Therefore, the SubyD approach admits no excuse because only if it is followed by most or, in a long term perspective, all space players the achievable results will be effective.

It looks pretty complicate to start the virtuous cycle of developing a sustainable space. The neutrality of technology is a good starting point.

In fact, technology is neutral and only its use can be for good or bad purposes: in the space sustainability framework, "good" or "bad" measures the capability of a given technology to easy the realization of both BK-Comp and FW-Comp.

In the next sections some technologies that are prone to the deployment of the SubyD approach and its pillar architectures based on backward and forward compatibility will be highlighted. The design based on sustainability requirements measures its effectiveness in terms of a quality parameter, the Sustainability design Efficiency (SdE) that can be expressed as:

$$SdE = \eta_{BW}\eta_{FW}\eta_{TK} \tag{8.1}$$

where η_{BW} , η_{FW} and η_{TK} are the design efficiencies related, respectively, to the use of BW-Comp, FW-Comp and *ally* technologies in the design. Each of the three factors of Eq. 8.1 can be increased by an extensive use of the existing space infrastructures, an informed and strategic vision on future missions and services and a brave and effective use of those technologies that support the SubyD approach. The unitary values of the three η_{BW} , η_{FW} and η_{TK} efficiencies, that would imply a unitary value of *SdE*, are very unlikely to be reached in the short, medium and perhaps also long term. In fact, $\eta_{BW} = 1$ would imply that the mission or service of the system under design can be performed without the launch of any additional hardware, $\eta_{FW} = 1$ would indicate that all future missions or services could take advantage from the system under design and $\eta_{TK} = 1$ would mean that all technologies adopted in the system under design be SubyD prone.

8 Technologies and Infrastructures for a Sustainable Space

Present values of the efficiencies in Eq. 8.1 are almost close to zero. To be optimistic, let's say that there is a wide margin of improvement that can be spent to increase the three factors and, through them, the SdE value. A coordinated effort of the various space players and focused standardization activities would easy the capability of each system under design to increase both η_{BW} and η_{FW} .

The conceptual flow of the SubyD approach is depicted in Figure 8.3. The design is based not only on the conventional set of system requirements but also on sustainability requirements that can be translated into three thresholds (A, B and C) of the three efficiencies composing the SdE quality parameter.

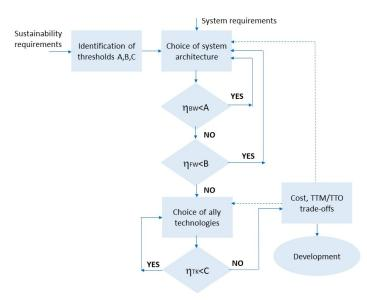


Fig. 8.3: Conceptual flow of the SubyD approach.

The three SubyD pillars are all important to meet the goal of a sustainable space, but there is a logical flux of actions that envisages a sequential check first on η_{BW} , then on η_{FW} and, after system architecture is finalized, on η_{TK} , as highlighted in Figure 8.3.

When the design meets the three thresholds, cost and time-to-market/time-tooperations might bring further trade-offs to be considered before the development phase, with eventual feedback on the choice of both system architecture and usable technologies.

The definition and the adoption of a sustainability-aware approach to the design of space networks encompass the formalization of novel and targeted Key Performance Indicators (KPIs) to effectively assess the sustainability of the integrated infrastructure in its broader sense. In 2019 the World Economic Forum has launched an initiative to develop a Space Sustainability Rating (SSR) tool, [15]. ESA and the MIT are developing the SSR tool to score the sustainability of manufacturers and operators on the basis of factors such as plans to de-orbit systems upon completion of missions; choice of orbital altitude; ability of systems to be detected and identified from the ground; collision-avoidance tools; size and number of objects left in space from the launch vehicle; and sharing of data. However, most of the considered KPIs of space sustainability are related to choices made in production phase (choice of the materials, lifetime, etc.) or they are related to the space mitigation/removal techniques that are implemented. The approach proposed in this Chapter calls for the definition of new KPIs that will have to take into account the following features:

- the level and the pervasiveness of the softwarization and virtualization of the specific technologies which are adopted in the considered systems and networks;
- the capabilities of inter-operation with previous and future technologies by means of BW-Comp and FW-Comp.

8.3.2 BW/FW Compatibility: Federated Satellite Systems

A concept that is strongly related to the need of BW/FW compatibility is the concept of Federated Satellite Systems(FSS), which is an evolution of Distributed Satellite Systems (DSS) [16]-[18].

A satellite federation consists of a group of satellites that during their mission may decide to establish opportunistic collaborations with other groups of satellites to share resources that are underutilized such as commodities, data storage, data processing, downlink capacity, power supply, or instrument time. Such collaboration should result in a benefit for the satellite operator that decide to establish it and should not lead to a degradation of performance for the main mission of satellites. Therefore, the concept of FSSs is strictly related to the capability to interoperate with other spacecrafts/constellations already deployed and or that will be deployed in the future which would allow the "reuse" of the same infrastructure to provide other services.

The concept of FSS was first introduced by Golkar [16] and mainly for Earth Observation constellations. Most of the previous works on FSS has focused on the business cases and opportunity to establish such a collaboration but not much effort has been posed to solve the challenging technical issues that are related to its implementation. In the short term, the concept of FSS could be implemented by using a negotiator node, a kind of gateway that adapts the communication protocols to enable the communication between satellites belonging to different communication systems and eventually operators. Newly designed missions should be flexible enough to intrinsically enable the establishment of opportunistic links between different satellite systems.

The feasibility of an effective FSS requires high level of flexibility both at paylaod level and at network level. On one hand, it should be possible to establish communication links between heterogeneous communication nodes, and hence the transceiver

must be highly adaptable and flexible. Moreover, opportunistic links between different constellations will make the network topology highly variable and hence, high level of adaptability is also required at network level. Finally, the feasibility of FSSs is strictly related to the feasibility of stable ISLs among heterogeneous spacecrafts, characterized by different sizes, characteristics and dynamic behaviour.

8.3.3 BW/FW Compatibility: Joint Communication and Sensing

The design of Information and Communication Technology (ICT) systems that are able to jointly perform communication and sensing (and localization as a specific type of sensing), is a hot research area [19]. Such systems are referred as Joint Communication and Sensing Systems (JCS). On one hand, there is a strong interest in using LEO mega-constellations born to provide broadband communication services, to provide Positioning Navigation and Timing (PNT) services mainly in the events in which GLobal Navigation Satellite Systems (GNSS) signals become unavailable (deep urban canyons, under dense foliage, during unintentional or intentional interference). Such a solution is a key enabler of the backward compatibility and hence, of the space sustainability, as already deployed infrastructure is reused to provide novel services. Research in this field is now focused on facing the following challenges:

- satellites do transmit satellite ephemerides and using the information that can be found in the two-line-element files introduces an error of kilometers due to several sources of perturbations.
- LEO are not equipped with atomic clocks so they are not tightly synchronized.
- LEO satellites are owned and operated by private entities which use proprietary protocols and hence novel specialized receivers must be developed that are capable for extracting navigation observables.

An emerging area of research is the network/satellite-based geolocalization of Internet of Remote Things [20] devices via satellites that are used to provide them communication services [21]-[22]. The need to geolocalize IoRT terminals is not only related to the possibility to provide location-based services but also to improve the communication performance. In the release 17 of [23], when proposing adaptation of 5G NR or Narrow Band (NB)-IoT standards to the use with satellites links, the assumption is the IoT terminals are equipped with GNSS receiver. This is not always feasible if the IoT terminals are low cost, battery-powered devices. Therefore, it would be crucial to localize them from the satellite by using the communication signals. On the other hand, much effort is nowadays also focused on the design of future space systems that can, by design, provide jointly communication/navigation and sensing. Therefore, such approach is a key enabler of the FW compatibility. In this framework, lot of research activity has addressed the issue of novel waveforms. In particular, the novel waveform OTFS, which has attracted interest for high date rate communications from LEO satellites (see Chapter 1), has also interesting char-

acteristics when joint communication and localization services must be provided [24].

8.3.4 Ally Technologies

As shown in Fig.8.4, the concept of FSS and JCS are key ingredients to make satellite infrastructure BW and FW compatible thus reducing the need to launch new nodes and infrastructure elements. The use of a negotiator node would enable the establishment of FSSs with currently deployed satellite systems and thus contributing to the BW compatibility. On the other hand, future missions should be designed with communication nodes already able to establish opportunistic links with other elements of the deployed infrastructure to provide novel services, thus enabling the FW compatibility. At the same time, the reuse of already deployed infrastructure (BW compatibility) will be enabled by the research in the field of JCS towards the use of signals transmitted by current systems (e.g., the use of communication signals for navigation purposes). On the other hand, the research on JCS aims to make future system more flexible and able to *natively* provide different services using the same signals. Moreover, in Fig.8.4 The key enabling technologies to the implementation of FSS and JCS, shown in Fig. 8.4, are presented in the rest of this Section.

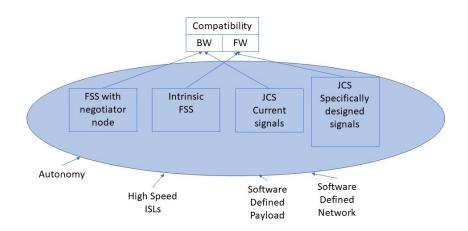


Fig. 8.4: Key technologies enagling BW/FW compatibility

8.3.4.1 Softwarization

The sustainability-driven design can take an enormous advantage from the choice of technologies that easy the development and management of system architectures being both backward and forward compatible over a long period of time.

A pervasive use of the Software Defined (SD) paradigm into the space system or infrastructure is a major ally to the easy, massive and lasting application of the backward and forward compatibility [3]. The SD approach can benefit both networking and data storage through the powerful decoupling between physical and control/service components [25]. In the last years the SD paradigm is receiving attention and focused efforts, in particular for integrated space-terrestrial frameworks (e.g. [26], [27]). In the medium and long term, architectures when even the SDN controller is in space are envisaged (Figure 8.5). Considering, then, that the FW compatibility moves the overall architecture ahead over a time sliding window, also the SDN controller could be moved from a current system to a future one, due to the flexibility of a full space-based SD approach and an effective coordinated effort among space players. Besides the obvious issues related to the pervasive implementation in space of new paradigms, like the SD approach, there is a further important aspect that relates to all sustainability ally technologies. Any technology that supports sustainability-prone design and architectures has to be sustainable itself. This, perhaps, is the most challenging aspect.

To understand the problem, let's focus for a moment on what is happening on the effort of terrestrial connectivity infrastructures to become "green". On one hand, the pervasiveness of connectivity is the key to render "green" most of the vertical domains, from energy to heath to industry, just to mention some very popular application realms. On the other hand, the pervasiveness and its consequences, like for instance the spreading of edge computing, the amount of small and spread around data centres, the increased transport and computational capacity related to the cloud operations need to become truly energy efficient so that pervasive connectivity be indeed a relief for the vertical sectors and, thus, for the Planet from the sustainability viewpoint [28]-[30]. Similarly, when dealing with space sustainability ally technologies, in particular with SDN, focused efforts are needed to render them energy efficient (e.g. [31],[32]).

8.3.4.2 Autonomy and AI tools

Automated systems are systems where the system knows exactly how to react for any situation that is predicted. When unpredicted situations occur the system gets stuck. On the other hand, an autonomous system is able to to react at its best in any possible situations. Historically, the work on spacecraft autonomy has been focused on deep-space exploration missions. In the framework of space sustainability, the introduction of some level of autonomy could be crucial for: i) prevention of collisions due to space debris; ii) spectrum and interference management [33]. Deep learning tools have been proposed to detect external threats (space debris) and react to avoid

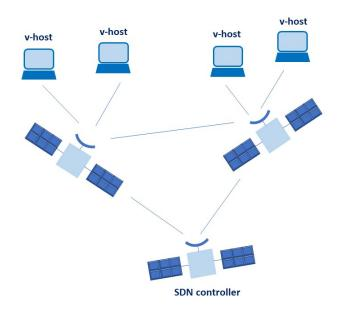


Fig. 8.5: Full space SDN approach.

collisions by replanning the route [34]-[36] to maximise mission efficiency and minimise the risk of collision with resident space objects. Moreover, autonomy could be used also for establishing more quickly, only based on local information, opportunistic connections with heterogenous spacecrafts to support the introduction of new missions [36]-[37]. In [37], a predictive algorithm was developed to estimate future satellite contacts and predict routes overtime in which federations can be established.

8.3.5 Very High-Speed Inter-Satellite/Inter-Layer Links

In such a highly softwarized space infrastructure, with many decentralized functions and high level of autonomy, higher volumes of signalling and control data will have to be exchanged by network nodes, besides the user data. It must be outlined, that space systems are part of a multi-layered architecture whose non terrestrials nodes are not only the satellites in different orbits, but also High Altitude Platforms (HAPs) and Unmanned Aerial Vehicles (UAVs). Therefore, high throughput links between space nodes and more in general space and aerial nodes are needed and the use of mmWave/optical links and more recently also of Terahertz links [38], become a key enabler of such a vision. As presented in Chapter 1, the use of Q/V bands in the feeder link of HTS systems for broadband services is a consolidated concept. Their use for ISLs but also inter-layer links between satellites (also in different orbits) and HAP/UAVS poses many challenges such as lack of channel models considering platform vibrations, related mispointing and tracking losses, high Doppler shifts besides the atmospheric attenuation. Novel waveforms and error correcting mechanisms should be investigated [39]. Another key issue that have an impact of the feasibility of mm-waves/THz links and on the trade-off between HW and SW implementation, between flexibility and number of nodes that are needed to cover a given service area, is the antenna design and beamforming architectures [40]. Some recent papers have proposed hybrid analog-digital implementation for beamforming in mm-waves UAV-ground links as a good trade-off between the flexibility offered by the full digital implementation and the lower power consumption associated to an analog implementation [41]. An important challenge for THz links is the need to fine alignment of pencil-beams in presence of high Doppler and relative speeds. In [42], the use of Reconfigurable Intelligent Superfaces (RISs) is proposed as a highly energy efficient fashion to facilitate the beam alignment.

8.4 Conclusions

The way for a truly sustainable space is paved with challenges and brave decisions as well as with a high degree of coordination among key players. It looks very hard, but the result would be very rewarding: an unprecedented growth in the ability of deploying and managing systems and infrastructures able to last much more than usual, due to the sliding time window of the forward compatibility that, in turns, moves from a convincing backward compatibility. It should be also noted that the efforts for energy efficiency reported in the literature are named "green" even if they are referred to the space realm. Perhaps, space sustainability could bring to a new two-dimensional colour definition: "green" and "blue". In fact, "green" is the goal of the impact on Earth of producing a given technology, while "blue" is the goal of the impact that technology should have in terms of space sustainability. The holistic nature of sustainability suggests that a sustainable space needs only "green-blue" technologies. What a fascinating and coloured goal!

References

- Ruggieri, M., Rossi, T. (2020). 'New fascinating challenges for space systems: Softwarization, ai-based robotization and sustainability. which role for cubesats?" in *Advances in the Astronautical Sciences* (pp.609-615). Univelt Inc..
- [2] A. Murtaza, S. J. H. Pirzada, T. Xu, and L. Jianwei, (2020) 'Orbital Debris Threat for Space Sustainability and Way Forward (review article)," in *IEEE*

Access, vol. 8, pp. 61000–61019, doi 0.1109/ACCESS.2020.2979505.

- [3] E. Cianca, M Ruggieri, 'Space Sustainability: towards the Future of Connectivity" in *Chapter 14, Women in Telecommunications*, Springer 89130679, to appear.
- [4] ESA, Applications/Telecommunications & Integrated Applications, (2022) Sustainable Connectivity in Space, https://www.esa.int
- [5] BSR, (2022) 'Sustainability in Space: The Next Frontier' https://www.bsr.org/en/emerging-issues/.
- [6] E. Howell, (2022) "SpaceX promises sustainability and safety for Starlink constellation", Space (Future US, Inc), https://www.space.com/spacexsustainability-safety-starlink-satellite-megaconstellation.
- [7] R. Shields, (2022) "Space sustainability as a national priority in the United States", Journal of Space Safety Engineering, Elsevier, pp.1-5, doi 10.1016/j.jsse.2022.08.002.
- [8] OneWeb, Responsible Space, (2022) https://oneweb.net/about-us/responsiblespace
- [9] Secure World Foundation, (2018) "Space Sustainability: a practical Guide", www.swfound.org
- [10] A. Fanfani, (2017) "Communication Techniques, Architecture and Services for Satellite Application in Critical scenarios" Ph. D. Thesis Dissertation.
- [11] S. Frey, S. Lemmens, B. Bastida Virgili, T. Flohrer, (2016) "Level of aherence to sdm guidelines" in *Technical Report Issue 1.0, ESA/ESOC Space Debris Office*, May 2016.
- [12] "Iadc space debris mitigation guidelines" in *Technical Report Issue 1.0*, Oct. 2002.
- [13] "European code of conduct for space debris mitigation" in *Technical Report Issue 1.0*, Jun. 2004.
- [14] M. Hosseinian, J.P. Choi, S.H. Chang, J. Lee, (2021) "Review of 5G NTN Standards Development and Technical Challenges for Satellite Integration With the 5G Network", IEEE Aerospace and Electronic Systems Magazine, Vol.36 N.8, pp. 22-31, doi 10.1109/MAES.2021.3072690.
- [15] M. Rathnasabapathy et al., Implementing the space sustainability rating: An innovative tool to foster long-term sustainability in orbit," in 72nd International Astronautical Congress, Dubai, United Arab Emirates, 25-29 October 2021
- [16] A. Golkar, "Federated satellite systems: A case study on sustain ability enhancement of space exploration systems architectures," in *Proceedings of the International Astronautical Congress, IAC*, vol. 11, pp. 9063–9076,01 2013.
- [17] J. A. Ruiz-de Azua, L. Fernandez, J. F. Munoz, M. Badia, R. Castella, C. Diez, A. Aguilella, S. Briatore, N. Garzaniti, A. Calveras, A. Golkar and A. Camps, "Proof-of-concept of a federated satellite system between two 6-unit cubesats for distributed earth observation satellite systems," in *Proc. of IGARSS 2019 -2019 IEEE International Geoscience and Remote Sensing Symposium*, 2019, pp. 8871–8874.
- [18] J. A. Ruiz-de Azua, N. Garzaniti, A. Golkar, A. Calveras, and A. Camps, "Towards federated satellite systems and internet of satellites: The

8 Technologies and Infrastructures for a Sustainable Space

federation deployment control protocol," in *Remote Sensing*, vol. 13, no. 5, 2021.

- [19] R. Giuliano, "The next generation network in 2030: Applications, services, and enabling technologies," in *Proc. of the 8th International Conference on Electrical Engineering*, Computer Science and Informatics (EECSI), 2021, pp. 294–298
- [20] M. De Sanctis, E. Cianca, G. Araniti, I. Bisio and R. Prasad, "Satellite Communications Supporting Internet of Remote Things," in *IEEE Internet of Things Journal*, vol. 3, no. 1, pp. 113-123, Feb. 2016, doi: 10.1109/JIOT.2015.2487046.
- [21] C. A. Hofmann and A. Knopp, "Tracking of remote IoT devices by satellite assisted geolocation," in *Proc. of IEEE International Conference on Communications (ICC)*, 2020, pp. 1–6.
- [22] I. S. Mohamad Hashim, A. Al-Hourani, and B. Ristic, "Satellite localization of IoT devices using signal strength and doppler measurements," in *IEEE Wireless Communications Letters*, vol. 11, no. 9, pp. 1910–1914, 2022.
- [23] 3GPP TR 38.821, "Solutions for NR to support non-terrestrial networks (NTN)," Technical Specification Group Radio Access Network, 16.0.0. 3rd Generation Partnership Project (3GPP), Tech. Rep., Jan.
- [24] S. Li, W. Yuan, C. Liu; Z. Wei; J. Yuan; B. Bai, D. W. K. Ng, "A Novel ISAC Transmission Framework Based on Spatially-Spread Orthogonal Time Frequency Space Modulation," in *IEEE Journal on Selected Areas in Communications*, vol. 40, no. 6, pp. 1854-1872, June 2022.
- [25] T. Rossi, C. Fragale, M. De Sanctis, E. Cianca, M. Ruggieri, H. Fenech, (2015) 'Software Defined Networking and High Throughput Satellite: the best matching for Space-based Communications Infrastructures" in *Proc. of the* 21st Ka and Broadband Communications Conference, Bologna (Italy), on line proceedings ISSN -2573-6124.
- [26] Y. Bi, G. Han. S. Xu, X. Wang, C. Lin, Z. Yu, P.Sun, (2019) 'Software Defined Space-Terrestrial Integrated Networks: Architecture, Challenges, and Solutions," in *IEEE Network*, pp-22-28, January/February, doi 10.1109/MNET.2018.1800193
- [27] T. Li, H. Zhou, H. Luo, and S. Yu, (2018) 'SERVICE: A software defined framework for integrated space-terrestrial satellite communication," in *IEEE Trans. Mobile Comput.*, vol. 17, no. 3, pp. 703-716.
- [28] T Huang, W. Yang, J. Wu, J. Ma, X. Zhang, D. Zhang, (2019) 'A Survey on Green 6G Network: Architecture and Technologies," in *IEEE Access*, pp. 175758-175768, doi 10.1109/ACCESS.2019.2957648.
- [29] A. Montazerolghaem, M. H. Yaghmaee, A. Leon-Garcia, (2020) 'Green Cloud Multimedia Networking: NFV/SDN Based Energy-Efficient Resource Allocation," in *IEEE Trans. on Green Communications and Networking*, Vol. 4, N. 3, pp. 873-888, doi 10.1109/TGCN.2020.2982821.
- [30] A. A. Z. Ibrahim, F. Hashim, A. Sali, N. K. Noordin, S. M. E. Fadul, (2022) 'A Multi-Objective Routing Mechanism for Energy Management Optimization

in SDN Multi-Control Architecture" in *IEEE Access*, pp. 20312-20327, doi 10.1109/ACCESS.2022.3149795.

- [31] Zhang J, Zhang X, Imran MA et al., (2017) "Energy efficient hybrid satellite terrestrial 5G networks with software defined features," in *KICS Journal of Communications and Networks*, vol. 19, no. 2, pp. 147-162, May 2017, doi 10.1109/JCN.2017.000024.
- [32] Z. Tu, H. Zhou, K. Li, M. Li, A. Tian, (2020) "An Energy-Efficient Topology Design and DDoS Attacks Mitigation for Green Software-Defined Satellite Network" in *IEEE Access*, pp 211434-211450, doi 10.1109/AC-CESS.2020.3039975.
- [33] A. Moubayed, T. Ahmed, A. Haque and A. Shami, "Machine Learning Towards Enabling Spectrum-as-a-Service Dynamic Sharing," in *in Proc. IEEE Canadian Conference on Electrical and Computer Engineering (CCECE)*, 2020, pp. 1-6, doi: 10.1109/CCECE47787.2020.9255817.
- [34] European Space Agency, "AIKO: Autonomous operations thanks to artificial intelligence", online available.
- [35] Vivek Kothari, Edgar Liberis, and Nicholas D. Lane, "The Final Frontier: Deep Learning in Space" in *in Proceedings of the 21st International Workshop on Mobile Computing Systems and Applications (HotMobile* '20). Association for Computing Machinery, New York, NY, USA, 45–49. https://doi.org/10.1145/3376897.3377864
- [36] Enrico Lagona, Samuel Hilton, Andoh Afful, Alessandro Gardi, Roberto Sabatini, "Autonomous Trajectory Optimisation for Intelligent Satellite Systems and Space Traffic Management," in *in Acta Astronautica*, Volume 194, 2022, Pages 185-201, ISSN 0094-5765, https://doi.org/10.1016/j.actaastro.2022.01.027.
- [37] J. A. Ruiz-De-Azua, V. Ramírez, H. Park, A. C. Augè and A. Camps, "Assessment of Satellite Contacts Using Predictive Algorithms for Autonomous Satellite Networks," in *in IEEE Access*, vol. 8, pp. 100732-100748, 2020, doi: 10.1109/ACCESS.2020.2998049.
- [38] Y. Li and Y. Chen, "Propagation Modeling and Analysis for Terahertz Intersatellite Communications Using FDTD Methods," in *in Proc. of IEEE International Conference on Communications Workshops (ICC Workshops)*, 2021, pp. 1-6, doi: 10.1109/ICCWorkshops50388.2021.9473712.
- [39] M. De Sanctis, E. Cianca, T. Rossi, C. Sacchi, L. Mucchi and R. Prasad, 'Waveform design solutions for EHF broadband satellite communications," in *IEEE Communications Magazine*, vol. 53, no. 3, pp. 18-23, March 2015, doi: 10.1109/MCOM.2015.7060477.
- [40] W. Jiang and H. D. Schotten, "Initial Access for Millimeter-Wave and Terahertz Communications with Hybrid Beamforming," in *in Proc. ICC 2022* - *IEEE International Conference on Communications*, 2022, pp. 3960-3965, doi: 10.1109/ICC45855.2022.9838386.
- [41] Z. Xiao et al., "A Survey on Millimeter-Wave Beamforming Enabled UAV Communications and Networking," in *in IEEE Communications Surveys & Tutorials*, vol. 24, no. 1, pp. 557-610, Firstquarter 2022, doi: 10.1109/COMST.2021.3124512.

- 8 Technologies and Infrastructures for a Sustainable Space
- [42] Tekbıyık, Kürşat et al. "Reconfigurable Intelligent Surface Empowered Terahertz Communication for LEO Satellite Networks." in *ArXiv abs/2007.04281* (2020).