Delving into the Devils of Bird's-eye-view Perception: A Review, Evaluation and Recipe

Hongyang Li^{*†}, Chonghao Sima^{*}, Jifeng Dai^{*}, Wenhai Wang^{*}, Lewei Lu^{*†}, Huijie Wang^{*}, Jia Zeng^{*}, Zhiqi Li^{*}, Jiazhi Yang^{*}, Hanming Deng^{*}, Hao Tian^{*}, Enze Xie^{*}, Jiangwei Xie, Li Chen, Tianyu Li, Yang Li, Yulu Gao, Xiaosong Jia, Si Liu, Jianping Shi, Dahua Lin and Yu Qiao

Abstract—Learning powerful representations in bird's-eye-view (BEV) for perception tasks is trending and drawing extensive attention both from industry and academia. Conventional approaches for most autonomous driving algorithms perform detection, segmentation, tracking, etc., in a front or perspective view. As sensor configurations get more complex, integrating multi-source information from different sensors and representing features in a unified view come of vital importance. BEV perception inherits several advantages, as representing surrounding scenes in BEV is intuitive and fusion-friendly; and representing objects in BEV is most desirable for subsequent modules as in planning and/or control. The core problems for BEV perception lie in (a) how to reconstruct the lost 3D information via view transformation from perspective view to BEV; (b) how to acquire ground truth annotations in BEV grid; (c) how to formulate the pipeline to incorporate features from different sources and views; and (d) how to adapt and generalize algorithms as sensor configurations vary across different scenarios. In this survey, we review the most recent works on BEV perception and provide an in-depth analysis of different solutions. Moreover, several systematic designs of BEV approach from the industry are depicted as well. Furthermore, we introduce a full suite of practical guidebook to improve the performance of BEV perception tasks, including camera, LiDAR and fusion inputs. At last, we point out the future research directions in this area. We hope this report will shed some light on the community and encourage more research effort on BEV perception. We keep an active repository to collect the most recent work and provide a toolbox for bag of tricks at https://github.com/OpenDriveLab/Birds-eye-view-Perception.

Index Terms—Bird's-eye-view (BEV) Perception, 3D Detection and Segmentation, Autonomous Driving Challenge.

1 INTRODUCTION

PERCEPTION recognition task in autonomous driving is essentially a 3D geometry are essentially a 3D geometry reconstruction to the physical world. As the diversity and number of sensors become more and more complicated in equipping the self-driving vehicle (SDV), representing features from different views in a unified perspective comes to vital importance. The wellknown bird's-eye-view (BEV) is a natural and straightforward candidate view to serve as a unified representation. Compared to its front-view or perspective view counterpart, which is broadly investigated [1, 2] in 2D vision domains, BEV representation bears several inherent merits. First, it has no occlusion or scale problem as commonly existent in 2D tasks. Recognizing vehicles with occlusion or crosstraffic could be better resolved. Moreover, representing objects or road elements in such form would favorably make it convenient for subsequent modules (e.g. planning, control) to develop and deploy.

In this survey, we term **BEV Perception** to indicate all

Manuscript received September, 2022; first revision September, 2023.

vision algorithms in sense of the BEV view representation for autonomous driving. Note that we do not intend to exaggerate BEV perception as a new research concept; instead, how to formulate new pipeline or framework under BEV view for better feature fusion from multiple sensor inputs, deserves more attention from the community.

1

1.1 Big Picture at a Glance

Based on the input data, we divide BEV perception research into three parts mainly - BEV camera, BEV LiDAR and BEV fusion. Fig. 1 depicts the general picture of BEV perception family. Specifically, **BEV camera** indicates visiononly or vision-centric algorithms for 3D object detection or segmentation from multiple surrounding cameras; **BEV LiDAR** describes detection or segmentation task from point cloud input; **BEV fusion** depicts the fusion mechanisms from multiple sensor inputs, such as camera, LiDAR, GNSS, odometry, HD-Map, CAN-bus, etc.

As described in Fig. 1, we group and classify fundamental perception algorithms (classification, detection, segmentation, tracking, etc.) with autonomous driving tasks into three levels, where the concept of BEV perception lies in the middle. Based on different combinations from the sensor input layer, fundamental task, and product scenario, a certain BEV perception algorithm could indicate accordingly. For instance, M²BEV [3] and BEVFormer [4] belonged to BEV camera track from multiple cameras to perform multiple tasks including 3D object detection and BEV map segmentation. BEVFusion [5] devised a fusion strategy in BEV

[•] **indicates equal contribution. For detailed role of each author, please refer to Author Contributions section.*

This is a joint work between Shanghai AI Lab and SenseTime. [†]Primary contact to: Hongyang Li hy@opendrivelab.com or Lewei Lu luotto@sensetime.com.

H. Li, C. Sima, J. Dai, H. Wang, J. Zeng, Z. Li, J. Yang, L. Chen, T. Li, Y. Li, X. Jia, D. Lin and Y. Qiao are with Shanghai AI Lab. L. Lu, H. Deng, H. Tian, J. Xie and J. Shi are with SenseTime. C. Sima and L. Chen are also with The University of Hong Kong; W. Wang is with the Chinese University of Hong Kong. E. Xie is with Huawei Inc. Y. Gao and S. Liu is with Beihang University.

SUBMITTED TO IEEE TRANSACTIONS ON PATTERN ANALYSIS AND MACHINE INTELLIGENCE

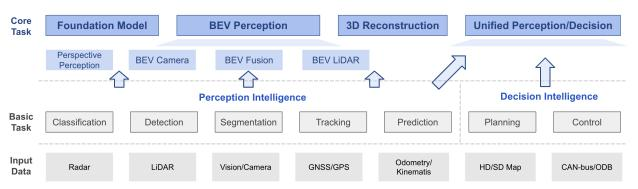


Fig. 1: The general picture of BEV perception at a glance, where consists of three sub-parts based on the input modality. BEV perception is a general task built on top of a series of fundamental tasks. For better completeness of the whole perception algorithms in autonomous driving, we list other topics (e.g., Foundation Model) as well.

space to perform 3D detection and tracking simultaneously from both camera and LiDAR inputs. Tesla [6] released its systematic pipeline to detect objects and lane lines in vector space (BEV) for L2 highway navigation and smart summon. In this report, we aim to summarize a general pipeline and key insights for recent advanced BEV perception research, apart from various input combinations and tasks.

1.2 Motivation to BEV Perception Research

When it comes to the motivation of BEV perception research, three important aspects need to be examined.

Significance. *Will BEV perception generate a real and meaningful impact on academia and/or society?* It is well-known that a tremendous performance gap exists between cameraonly and LiDAR solutions. For example, as of submission in August 2022, the gap between first-ranking camera-only and LiDAR methods exceed 20% on nuScenes dataset [7] and 30% on Waymo benchmark [8].This naturally prompts us to investigate whether the camera-only solutions can beat or be on par with the LiDAR approaches.

From the academic perspective, the very essence of designing a camera-based pipeline such that it outperforms LiDAR, is better to understand the view transformation process from a 2D, appearance input to a 3D, geometry output. How to transfer camera features into geometry representations as does in point cloud leaves a meaningful impact for the academic society. On the industrial consideration, the cost of a suite of LiDAR equipment into SDV is expensive; OEMs (Original Equipment Manufacturer, e.g., Ford, BMW, etc.) prefer a cheap as well as accurate deployment for software algorithms. Improving camera-only algorithms to LiDAR's naturally fall into this goal since the cost of a camera is usually 10x times cheaper than LiDAR. Moreover, camera based pipeline can recognize long-range distance objects and color-based road elements (e.g., traffic lights), both of which LiDAR approaches are incapable of.

Although there are several different solutions for camera and LiDAR based perception, BEV representation is one of the best candidates for LiDAR based methods in terms of superior performance and industry-friendly deployment. Moreover, recent trends show that BEV representation also has huge progress for multi-camera inputs. Since camera and LiDAR data can be projected to BEV space, another potential for BEV is that we can easily fuse the feature from different modalities under a unified representation.

2

Space. Are there open problems or caveats in BEV perception that require substantial innovation? The gist behind BEV perception is to learn a robust and generalizable feature representation from both camera and LiDAR inputs. This is easy in LiDAR branch as the input (point cloud) bears such a 3D property. This is non-trivial otherwise in the camera branch, as learning 3D spatial information from monocular or multi-view settings is difficult. While we see there are some attempt to learn better 2D-3D correspondence by pose estimation [9] or temporal motion [10], the core issue behind BEV perception requires a substantial innovation of depth estimation from raw sensor inputs, esp. for the camera branch.

Another key problem is how to fuse features in early or middle stage of the pipeline. Most sensor fusion algorithms treat the problem as a simple object-level fusion or naive feature concatenation along the blob channel. This might explain why some fusion algorithms behave inferior to LiDAR-only solutions, due to the misalignment or inaccurate depth prediction between camera and LiDAR. How to align and integrate features from multi-modality input plays a vital role and thereby leaves extensive space to innovate.

Readiness. Are key conditions (e.g. dataset, benchmark) ready to conduct BEV perception research? The short answer is yes. As BEV perception requires both camera and LiDAR, high-quality annotation and accurate alignment between 2D and 3D objects are two key evaluations for such benchmarks. While KITTI [11] is comprehensive and draws much attention in early autonomous driving research, large-scale and diverse benchmarks such as Waymo [8], nuScenes [7], Argoverse [12] provide a solid playground for validating BEV perception ideas. These newly proposed benchmarks usually feature high-quality labels; the scenario diversity and data amount also scale up to great extent. Furthermore, open challenges [13] on these leaderboards give a fair setting on the held-out test data, where all state-of-the-arts can be compared in an open and prompt sense.

As for the algorithm readiness, recent years have witnessed a great blossom for general vision, where Transformer [14], ViT [15, 16], Masked Auto-encoders (MAE) [17] and CLIP [18], etc., achieve impressive gain over conventional methods. We believe these work would benefit and

inspire greatness for of BEV perception research.

Based on the discussions of the three aspects above, we conclude that BEV perception research has great potential impact, and deserves massive attention from both academia and industry to put great effort for a long period. Compared to the recent surveys on 3D object detection [19, 20, 21, 22, 23], our survey not only summarizes recent BEV perception algorithms at a more high level and formulates them into a general pipeline, but also provides useful recipe under such context, including solid data augmentation in both camera-based and LiDAR-based settings, efficient BEV encoder design, perception heads and loss function family, useful test-time augmentation (TTA) and ensemble policy, and so on. We hope this survey can be a good starting point for new beginners and an insightful discussion for current researchers in this community.

1.3 Contributions

The main contributions in this survey are three-fold:

- We review the whole picture of BEV perception research in recent years, including high-level philosophy and in-depth detailed discussion.
- 2) We elaborate on a comprehensive analysis of BEV perception literature. The core issues such as depth estimation, view transformation, sensor fusion, domain adaptation, etc., are covered. Several important industrial system-level designs for BEV perception are introduced and discussed as well.
- 3) We provide a practical guidebook, besides theoretical contribution, for improving the performance in various BEV perception tasks. Such a release could facilitate the community to achieve better performance in a grab-and-go recipe sense.

2 BACKGROUND IN 3D PERCEPTION

In this section, we present the essential background knowledge in 3D perception. In Sec. 2.1, we review conventional approaches to perform perception tasks, including monocular camera based 3D object detection, LiDAR based 3D object detection and segmentation, and sensor fusion strategies. In Sec. 2.2, we introduce predominant datasets in 3D perception, such as KITTI dataset [11], nuScenes dataset [7] and Waymo Open Dataset [8].

2.1 Task Definition and Related Work

Monocular Camera-based Object Detection. Monocular camera-based methods take an RGB image as input and attempt to predict the 3D location and category of each object. The main challenge of monocular 3D detection is that the RGB image lacks depth information, so these kinds of methods need to predict the depth. Due to estimating depth from a single image being an ill-posed problem, typically monocular camear-based methods have inferior performance than LiDAR-based methods.

LiDAR Detection and Segmentation. LiDAR describes surrounding environments with a set of points in the 3D space, which capture geometry information of objects. Despite the

lack of color and texture information and the limited perception range, LiDAR-based methods outperform camerabased methods by a large margin due to the depth prior.

3

Sensor Fusion. Modern autonomous vehicles are equipped with different sensors such as cameras, LiDAR and Radar. Each sensor has advantages and disadvantages. Camera data contains dense color and texture information but fails to capture depth information. LiDAR provides accurate depth and structure information but suffers from limited range and sparsity. Radar is more sparse than LiDAR, but has a longer sensing range and can capture information from moving objects. Ideally, sensor fusion would push the upper bound performance of the perception system, and yet how to fuse data from different modalities remains a challenging problem.

2.2 Datasets and Metrics

We introduce some popular autonomous driving datasets and the common evaluation metrics. Tab. 1 summarizes the main statistics of prevailing benchmarks for BEV perception. Normally, a dataset consists of various scenes, each of which is of different length in different datasets. The total duration ranges from tens of minutes to hundreds of hours. For BEV perception tasks, 3D bounding box annotation and 3D segmentation annotation are essential and HD-Map configuration has become a mainstream trend. Most of them can be adopted in different tasks. A consensus reached that sensors with multiple modalities and various annotations are required. More types of data [7, 12, 24, 25, 33, 39] are released such as IMU/GPS and CAN-bus. Similar to the Kaggle and EvalAI leaderboards, we reveal the total number of submissions on each dataset to indicate the popularity of a certain dataset.

2.2.1 Datasets

KITTI Dataset. KITTI [11] is a pioneering autonomous driving dataset proposed in 2012. It has 7481 training images and 7518 test images for 3D object detection tasks. It also has corresponding point clouds captured from the Velodyne laser scanner. The test set is split into 3 parts: easy, moderate, and hard, mainly by the bounding box size and the occlusion level. The evaluation of object detection is of two types: 3D object detection evaluation and bird's eye view evaluation. KITTI is the first comprehensive dataset for multiple autonomous driving tasks, and it draws massive attention from the community.

Waymo Dataset. The Waymo Open Dataset v1.3 [8] contains 798, 202 and 80 video sequences in the training, validation, and testing sets, respectively. Each sequence has 5 LiDARs and 5 views of side left, front left, front, front right and side right image resolution is 1920×1280 pixels or 1920×886 pixels. Waymo is large-scale and diverse. It is evolving as the dataset version keeps updating. Each year Waymo Open Challenge would define new tasks and encourage the community to work on the problems.

nuScenes Dataset. The nuScenes Dataset [7] is a large scale autonomous driving dataset which contains 1000 driving scenes in two cities. 850 scenes are for training/validation and 150 are for testing. Each scene is 20s long. It has 40k

SUBMITTED TO IEEE TRANSACTIONS ON PATTERN ANALYSIS AND MACHINE INTELLIGENCE

TABLE 1: BEV Perception datasets at a glance. **Scenes** indicates clips of dataset, and the length of scene is varying for diverse datasets. Under **Region**, "AS" for Asia, "EU" for Europe, "NA" for North America, "Sim" for simulation data. Under **Sensor Data**, "Scans" for point cloud. Under **Annotation**, **Frames** implies the number of 3D bbox/ 3D lane annotation frames, **3D bbox/ 3D lane** represents the number of 3D bbox/ 3D lane annotation instances, **3D seg.** means the number of segmentation annotation frames of point cloud. "# Subm." denotes the popularity of a particular dataset by the number of submissions on Kaggle. † refers that the statistic is unavailable; – means that the field is non-existent.

Dataset	Year	Pagion		Senso	r Data			Anno	tation	HD-Map	Other Data	# Subm.	
Dataset	Ieal	Region	Scenes	enes Hours S		Images	Frames	3D bbox	3D lane	3D seg.	11D-wiap		Other Data
KITTI [11]	2012	EU	22	1.5	15k	15k	15k	80k	-	-	×	-	380+
Waymo [8]	2019	NA	1150	6.4	230k	12M	230k	12M	-	50k	×	-	200+
nuScenes [7]	2019	NA/AS	1000	5.5	390k	1.4M	40k	1.4M	-	40k	1	CAN-bus	350+
Argo v1 [24]	2019	NA	113	0.6	22k	490k	22k	993k	-	-	1	-	100+
Argo v2 [12]	2022	NA	1000	4	150k	2.7M	150k	†	-	-	1	-	10+
ApolloScape [25]	2018	AS	103	2.5	29k	144k	144k	70k	†	-	1	-	200+
OpenLane [26]	2022	NA	1000	6.4	-	200k	200k	-	880k	-	×	-	-
ONCE-3DLanes [27]	2022	AS	†	†	-	211k	211k	-	†	-	×	-	-
Lyft L5 [28]	2019	AF	366	2.5	46k	240k	46k	1.3M	-	-	×	-	500+
A* 3D [29]	2019	AS	†	55	39k	39k	39k	230k	-	-	×	-	-
H3D [30]	2019	NA	160	0.8	27k	83k	27k	1.1M	-	-	×	-	-
SemanticKITTI [31]	2019	EU	22	1.2	43k	-	-	-	-	43k	×	-	30+
A2D2 [32]	2020	EU	†	†	12.5k	41k	12.5k	43k	-	41k	×	-	-
Cityscapes 3D [33]	2020	-	†	2.5	-	5k	5k	40k	-	-	×	IMU/GPS	400+
PandaSet [34]	2020	NA	179	†	16k	41k	14k	†	-	60k	×	-	-
KITTI-360 [35]	2020	EU	11	†	80k	320k	80k	68k	-	80k	×	-	30+
Cirrus [36]	2020	-	12	†	6285	6285	6285	†	-	-	×	-	-
ONCE [37]	2021	AS	†	144	1M	7M	15k	417k	-	-	×	-	-
AIODrive [38]	2021	Sim	100	2.8	100k	1M	100k	26M	-	100k	1	-	-
DeepAccident [39]	2022	Sim	464	†	131k	786k	131k	1.8M	-	131k	1	-	-

keyframes with entire sensor suite including 6 cameras, 1 LiDAR and 5 Radars. The camera image resolution is 1600×900 . Meanwhile, corresponding HD-Map and CANbus data are released to explore assistance of multiple inputs. nuScenes becomes more and more popular in the academic literature as it provides a diverse multi-sensor setting; the data scale is not as large as Waymo's, making it efficient to fast verify idea on this benchmark.

2.2.2 Evaluation Metrics

LET-3D-APL. In the camera-only 3D detection, LET-3D-APL is used as the metric instead of 3D-AP. Compared with the 3D intersection over union (IoU), the LET-3D-APL allows longitudinal localization errors of the predicted bounding boxes up to a given tolerance. LET-3D-APL penalizes longitudinal localization errors by scaling the precision using the localization affinity. The definition of LET-3D-APL is mathematically defined as:

LET-3D-APL =
$$\int_0^1 p_L(r)dr = \int_0^1 \overline{a}_l \cdot p(r)dr, \quad (1)$$

where $p_L(r)$ indicates the longitudinal affinity weighted precision value, the p(r) means the precision value at recall r, and the multiplier \bar{a}_l is the average longitudinal affinity of all matched predictions treated as TP (true positive).

mAP. The mean Average Precision (mAP) is similar to the well-known AP metric in the 2D object detection, but the matching strategy is replaced from IoU to the 2D center distance on the BEV plane. The AP is calculated under dif-

ferent distance thresholds: 0.5, 1, 2, and 4 meters. The mAP is computed by averaging the AP in the above thresholds.

NDS. The nuScenes detection score (NDS) is a combination of several metrics: mAP, mATE (Average Translation Error), mASE (Average Scale Error), mAOE (Average Orientation Error), mAVE (Average Velocity Error) and mAAE (Average Attribute Error). The NDS is computed by using the weight-sum of the above metrics. The weight of mAP is 5 and 1 for the rest. In the first step the TP_{error} is converted to TP_{score} as shown in Eqn. 2, then Eqn. 3 defines the NDS:

$$TP_{score} = max(1 - TP_{error}, 0.0), \qquad (2)$$

4

$$NDS = \frac{5 \cdot mAP + \sum_{i=1}^{5} TP_{score}^{i}}{10}.$$
 (3)

3 METHODOLOGY OF BEV PERCEPTION

In this section, we describe in great details various perspectives of BEV perception from both academia and industry. We differentiate BEV pipeline in three settings based on the input modality, namely BEV Camera (camera-only 3D perception) in Sec. 3.1, BEV LiDAR in Sec. 3.2 and BEV Fusion in Sec. 3.3, and summarize industrial design of BEV perception in Sec. 3.4.

Tab. 2 summarizes the taxonomy of BEV perception literature based on input data and task type. We can see that there is trending research for BEV perception published in top-tiered venues. The task topics as well as the formulation pipelines (contribution) can be various, indicating a blossom of the 3D autonomous driving community. Tab. 3 depicts the

SUBMITTED TO IEEE TRANSACTIONS ON PATTERN ANALYSIS AND MACHINE INTELLIGENCE

TABLE 2: BEV perception literature in recent years. Under **Input Modality**, "L" for LiDAR, "SC" for single camera, "MC" for multi camera, "T" for temporal information. Under **Task**, "ODet" for 3D object detection, "LDet" for 3D lane detection, "MapSeg" for map segmentation, "Plan" for motion planning, "MOT" for multi-object tracking. **Depth Supervision** means either camera-only model uses sparse/dense depth map to supervise the model, ✓ for yes, X for no, - for LiDAR-input model. Under **Dataset**, "nuS" nuScenes dataset [7], "WOD" Waymo Open Dataset [8], "KITTI" KITTI dataset [11], "Lyft" Lyft Level 5 Dataset [28], "OpenLane" OpenLane dataset [26], "AV" Argoverse Dataset [24], "Carla" carla simulator [40], "SUN" SUN RGB-D dataset [41], "ScanNet" ScanNet indoor scenes dataset [42].

Method	lethod Venue		Task	Depth Supervision	Dataset	Contribution
OFT [43]	BMVC 2019	SC	ODet	X X	KITTI	Feature Projection to BEV
VoxelNet [44]	CVPR 2018	L	ODet	-	KITTI	Implicit voxel grids transformed to BEV
PointPillars [45]	CVPR 2019	L	ODet	-	KITTI	Voxelization with pillars as BEV
CaDDN [46]	CPVR 2021	SC	ODet	1	KITTI/WOD	Depth Distribution with Supervision
DfM [10]	ECCV 2022	SC	ODet	1	KITTI	Motion to Depth to Voxel to BEV
BEVDet [47]	arXiv 2022	MC	ODet	X	nuS	BEV space data augmentation
PETR [48]	arXiv 2022	MC	ODet	×	nuS	Implicit BEV Pos Embed
BEVDepth [49]	arXiv 2022	MC/T	ODet	1	nuS	Depth Correction
ImVoxelNet [50]	WACV 2022	SC/MC	ODet	×	nuS/KITTI SUN/ScanNet	Camera Pose with Grid Sampler to BEV
M ² BEV [3]	arXiv 2022	MC	ODet/MapSeg	×	nuS	BEV Representation without Depth
PolarFormer [51]	arXiv 2022	MC	ODet/MapSeg	×	nuS	Polar-ray Representation in BEV
BEVFormer [4]	ECCV 2022	MC/T	ODet/MapSeg	×	nuS/WOD	Transformer for BEV feature
BEVFusion [5]	arXiv 2022	MC/L	ODet/MapSeg	-	nuS	Fusion on BEV from Camera and LiDAR
Cam2BEV [52]	ITSC 2020	MC	MapSeg	×	Synthetic	Homo-graphic Projection to BEV
FIERY [53]	ICCV 2021	MC	MapSeg	X	nuS/Lyft	Future Prediction in BEV space
CVT [54]	CVPR 2022	MC	MapSeg	×	nuŚ	Camera Intrinsics BEV Projection
HDMapNet [55]	ICRA 2022	MC/L/T	MapSeg	-	nuS	Feature Fusion under BEV
Image2Map [56]	ICRA 2022	SC/T	MapSeg	×	nuS/Lyft/AV	Polar-ray Transformer in BEV
LSS [57]	ECCV 2020	MC	MapSeg/Plan	× ×	nuS/Lfyt	First Depth Distribution
ST-P3 [58]	ECCV 2022	MC/T	MapSeg/Plan	/	nuS/Carla	End to End P3 with Temporal Info
3D LaneNet [59]	ICCV 2019	SC	LDet	X X	OpenLane	IPM Projection to BEV space
STSU [60]	ICCV 2021	SC	LDet	×	nuS	Query-based Centerline in BEV
PersFormer [26]	ECCV 2022	SC	LDet	×	OpenLane	Perspective Transformer for BEV

performance gain of 3D object detection and segmentation on popular leaderboards over the years. We can observe that the performance gain improves significantly in spirit of BEV perception knowledge.

3.1 BEV Camera

3.1.1 General Pipeline

Camera-only 3D perception attracts a large amount of attention from academia. The core issue is that 2D imaging process inherently cannot preserve 3D information, hindering precise object localization without accurate depth extraction. Camera-only 3D perception can be split into three domains: monocular setting, stereo setting and multi-camera setting. Since multi-camera methods often start with a monocular baseline, we start with monocular baseline setting as well. We use "2D space" to refer to perspective view with pixel coordinates, "3D space" to refer to 3D real-world space with world coordinates, and "BEV space" to refer to bird's eye view in the following context.

As depicted in Fig. 2, a general camera-only 3D perception system can be divided into three parts: 2D feature extractor, view transformation module (optional), and 3D decoder. As camera-only 3D perception has the same input as 2D perception, the general feature extractor can be formulated as:

$$\mathcal{F}_{2D}^*(u,v) = M_{feat}(\mathcal{I}^*(u,v)), \tag{4}$$

where \mathcal{F}_{2D} denotes 2D feature, \mathcal{I} denotes image, M_{feat} denotes 2D feature extractor, u, v denote coordinates on 2D plane and * denotes one or more images and corresponding 2D features. In 2D feature extractor, there exists

a huge amount of experience in 2D perception that can be considered in 3D perception, in the form of backbone pretraining [79, 80]. The view transformation module largely differentiates from 2D perception system. Note that not all 3D perception methods have a view transformation module, and some detect objects in 3D space directly from features in 2D space [80, 81, 82]. As depicted in Fig. 2, there are generally three ways to perform view transformation. Such a transformation can be formulated as:

$$\mathcal{F}_{3D}(x, y, z) = M_{trans} \begin{pmatrix} \mathcal{F}_{2D}^*(\hat{u}, \hat{v}), \begin{bmatrix} \mathbf{R} & \mathbf{T} \end{bmatrix}, \mathbf{K} \end{pmatrix}, \quad (5)$$

where \mathcal{F}_{3D} denotes 3D (or voxel) feature, x, y, z denote coordinates in 3D space, M_{trans} denotes view transformation module, \hat{u}, \hat{v} denote corresponding 2D coordinates in terms of x, y, z, $\begin{bmatrix} \mathbf{R} & \mathbf{T} \end{bmatrix}$ and \mathbf{K} are camera extrinsics and intrinsics as described in Sec. B of Appendix. Note that some methods do not rely on camera extrinsics and intrinsics. The 3D decoders receive the feature in 2D/3D space and output 3D perception results such as 3D bounding boxes, BEV map segmentation, 3D lane keypoints and so on. Most 3D decoders come from LiDAR-based methods [44, 67, 83, 84] which perform detection in voxel-space/BEV space, but there are still some camera-only 3D decoders that utilize the feature in 2D space [81, 82, 85] and directly regress the localization of 3D objects.

3.1.2 View Transformation

View transformation module is pivotal in camera-only 3D perception, as it serves as the primary unit for constructing 3D data and encoding 3D prior assumptions. Recent studies [3, 4, 10, 26, 47, 48, 49, 51, 56, 59] have centered on enhancing this module. We divide the view transformation

6

SUBMITTED TO IEEE TRANSACTIONS ON PATTERN ANALYSIS AND MACHINE INTELLIGENCE

TABLE 3: Performance comparison of BEV perception algorithms on popular benchmarks. We classify different approaches following Tab. 2. Under **Modality**, "SC", "MC", "L" denote single camera, multi camera and LiDAR, respectively. Under **Task Head**, "Det" designates 3D object/lane detection task, and "Seg" indicates BEV map segmentation task. Under **KITTI ODet**, we report AP_{40} of 3D object at Easy, Moderate and Hard level in KITTI dataset [11]. Under **nuS ODet**, we report **NDS** and mAP of 3D object in nuScenes dataset [7]. Under **nuS MapSeg**, we report mIOU score of DRI(drivable area) and LAN(lane, a.k.a divider) categories in nuScenes Map Segmentation setting. Under **OL**, we report F1 score of 3D laneline in OpenLane dataset [26]. Under **WOD**, we report LET-APL [61] for camera-only 3D object detection and APH/L2 [8] for any modality 3D object detection in Waymo Open Dataset [8]. * denotes results reported by the original papers.

Methods	N	Iodalit	y	Task	Head	KITTI ODet %			nuS	ODet	nuS N	MapSeg	OL	W	WOD	
wiethous	SC	MC	L	Det	Seg	Easy	Mod.	Hard	NDS	mAP	DRI	LAN	F1	LET	APH/L2	
OFT [43]	1	-	-	1	-	2.50	3.28	2.27	-	-	-	-	-	-	-	
CaDDN [46]	1	-	-	1	-	19.17	13.41	11.46	-	-	-	-	-	-	-	
ImVoxelNet [50]	1	1	-	1	-	17.15	10.97	9.15	-	0.518*	-	-	-	-	-	
DfM [10]	1	-	-	1	-	22.94	16.82	14.65	-	-	-	-	-	-	-	
PGD [62]	1	-	-	1	-	19.05	11.76	9.39	0.448	0.386	-	-	-	0.5127	-	
BEVerse [63]	-	1	-	1	-	-	-	-	0.531	0.393	-	-	-	-	-	
PointPillars [45]	-	-	1	1	-	-	-	-	0.550	0.401	-	-	-	-	-	
BEVDet [47]	-	1	-	1	-	-	-	-	0.552	0.422	-	-	-	-	-	
BEVDet4D [64]	-	1	-	1	-	-	-	-	0.569	0.451	-	-	-	-	-	
BEVDepth [49]	-	1	-	1	-	-	-	-	0.609	0.520	-	-	-	-	-	
DSGN [65]	-	1	-	1	-	73.50	52.18	45.14	-	-	-	-	-	-	-	
PV-RCNN [66]	-	-	1	1	-	-	-	-	-	-	-	-	-	-	0.7152	
CenterPoint [67]	-	-	1	1	-	-	-	-	0.673	0.603	-	-	-	-	0.7193	
SST [68]	-	-	1	1	-	-	-	-	-	-	-	-	-	-	0.7281	
AFDetV2 [69]	-	-	1	1	-	-	-	-	0.685	0.624	-	-	-	-	0.7312	
PV-RCNN++ [70]	-	-	1	1	-	-	-	-	-	-	-	-	-	-	0.7352	
Pyramid-PV [71]	-	-	1	1	-	-	-	-	-	-	-	-	-	-	0.7443	
MPPNet [72]	-	-	1	1	-	-	-	-	-	-	-	-	-	-	0.7567	
M ² BEV [3]	-	1	-	1	1	-	-	-	0.474	0.429	77.3	40.5	-	-	-	
BEVFormer [4]	-	1	-	1	1	-	-	-	0.569	0.481	80.1	25.7	-	0.5616	-	
PolarFormer [51]	-	1	-	1	1	-	-	-	0.572	0.493	82.6	46.2	-	-	-	
PointPainting [73]	-	1	1	1	-	-	-	-	0.581	0.464	-	-	-	-	-	
MVP [74]	-	1	1	1	-	-	-	-	0.705	0.664	-	-	-	-	-	
AutoAlign [75]	-	1	1	1	-	-	-	-	0.709	0.658	-	-	-	-	-	
TransFusion [76]	-	1	1	1	-	-	-	-	0.717	0.689	-	-	-	-	-	
DeepFusion [77]	-	1	1	1	-	-	-	-	-	-	-	-	-	-	0.7554	
AutoAlignV2 [78]	-	1	1	1	-	-	-	-	0.724	0.684	-	-	-	-	-	
BEVFusion [5]	-	1	1	1	1	-	-	-	0.761	0.750	85.5	53.7	-	-	0.7633	
3D-LaneNet [59]	1	-	-	1	-	-	-	-	-	-	-	-	0.441	-	-	
PersFormer [26]	1	-	-	1	-	-	-	-	-	-	-	-	0.505	-	-	

techniques into three principal streams. The first stream, designated as "2D-3D methods", commences with 2D image features and "lifts" 2D features to 3D space via depth estimation. The second stream, recognized as "3D-2D methods", originates in 3D space, and encode 2D feature to 3D space via 3D-to-2D projection mapping. The first two stream explicitly model geometric transformation relationships. In contrast, the third stream, denoted as "pure-network-based methods", utilizes neural networks to implicitly acquire the geometric transformation. Fig. 3 presents a summary roadmap of performing view transformation, and they are analyzed in details below.

(1) **2D-3D methods:** The *2D-3D* method, firstly introduced by LSS [57], predicts grid-wise depth distribution on 2D features, then "lifts" the 2D features to voxel space based on depth, and conducts downstream tasks similar to LiDARbased methods. This process can be formulated as:

$$\mathcal{F}_{3D}(x,y,z) = \left[\mathcal{F}_{2D}^*(\hat{u},\hat{v}) \otimes \mathcal{D}^*(\hat{u},\hat{v})\right]_{xyz},\tag{6}$$

where $\mathcal{F}_{3D}(x, y, z)$ and $\mathcal{F}^*_{2D}(\hat{u}, \hat{v})$ remain the same meaning as Eqn. 5, $\mathcal{D}^*(\hat{u}, \hat{v})$ represents predicted depth value or distribution at (\hat{u}, \hat{v}) , and \otimes denotes outer production or similar operations. Note that this is very different from pseudo-LiDAR methods [86, 87] whose depth information is extracted from a pretrained depth estimation model and the lifting process occurs before 2D feature extraction. After LSS [57], there is another work following the same idea of formulating depth as bin-wise distribution, namely CaDDN [46]. CaDDN employs a similar network to predict categorical depth distribution, squeezes the voxel-space feature down to BEV space, and performs 3D detection at the end. The main difference between LSS [57] and CaDDN [46] is that CaDDN uses depth ground truth to supervise its categorical depth distribution prediction, thus owing a superior depth network to extract 3D information from 2D space. This track comes subsequent work such as BEVDet [47] and its temporal version BEVDet4D [64], BEVDepth [49],

This work is licensed under a Creative Commons Attribution-NonCommercial-NoDerivatives 4.0 License, For more information, see https://creativecommons.org/licenses/bv-nc-nd/4.0/

SUBMITTED TO IEEE TRANSACTIONS ON PATTERN ANALYSIS AND MACHINE INTELLIGENCE

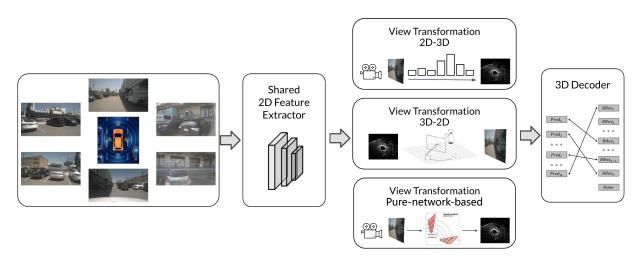


Fig. 2: The general pipeline of BEV Camera (camera-only perception). There are three parts, including 2D feature extractor, view transformation and 3D decoder. In view transformation, there are two ways to encode 3D information - one is to predict depth information from 2D feature; the other is to sample 2D feature from 3D space.

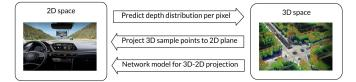
BEVFusion [5, 88], and others [65, 80, 89]. Note that in stereo setting, depth value/distribution is much more easier to be obtained via the strong prior where the distance between the pair of cameras (namely *baseline* of the system) are supposed to be constant. This can be formulated as:

$$\mathcal{D}(u,v) = f \times \frac{b}{d(u,v)},\tag{7}$$

where d(u, v) is the horizontal disparity on the pair of images at location (u, v) (usually defined in the left image), f is the focal length of cameras as in Sec. B of Appendix, $\mathcal{D}(u, v)$ is the depth value at (u, v), and b is the length of the baseline. Stereo methods such as LIGA Stereo [89] and DSGN [65] utilize this strong prior and perform on par with LiDAR-based alternatives on KITTI leaderboard [11].

(2) **3D-2D methods:** The second branch (3D to 2D) can be originated back to thirty years ago, when Inverse Perspective Mapping (IPM) [90] formulated the projection from 3D space to 2D space conditionally hypothesizing that the corresponding points in 3D space lie on a horizontal plane. Such a transformation matrix can be mathematically derived from camera intrinsic and extrinsic parameters [91], and the detail of this process is presented in Sec. B of Appendix. A series of work apply IPM to transform elements from perspective view to bird's eye view in an either preprocessing or post-processing manner. In context of view transformation, feature projection method from 3D to 2D is first introduced by OFT-Net [43]. OFT-Net forms a uniformly distributed 3D voxel feature grid, populating voxels by aggregating image features from corresponding projection regions. The orthographic BEV feature map is then acquired by summing voxel features vertically. Recently, inspired by Tesla's technical roadmap for the perception system [6], a combination of 3D-2D geometric projection and neural network becomes popular [4, 26, 85, 92]. Note that the cross-attention mechanism in transformer architecture conceptually meets the need of such a geometric projection, as denoted by:

$$\mathcal{F}_{3D}(x, y, z) = CrossAttn(q: P_{xyz}, k \ v: \mathcal{F}_{2D}^*(\hat{u}, \hat{v})), \quad (8)$$



7

Fig. 3: Taxonomy of View Transformation. From the **2D-3D** methods, LSS-based approaches [5, 46, 47, 49, 57, 64, 88] predict depth distribution per pixel from 2D feature. From the **3D-2D** methods, homographic matrix based methods [4, 26, 92] presume sparse 3D sample points and project them to 2D plane via camera parameters. **Pure-network-based** methods [94, 95, 96, 97, 98] adopt MLP or transformer to implicitly model the projection from 3D space to 2D plane.

where q, k, v stand for query, key and value, P_{xyz} is predefined anchor point in voxel space, and other notations follow Eqns. 4 and 5. Some approaches [4, 85] utilize camera parameters to project P_{xyz} to image plane for fast convergence of the model. To obtain robust detection results, BEVFormer [4] exploits the cross-attention mechanism in transformer to enhance the modeling of 3D-2D view transformation. Others [50, 93] alleviate grid sampler to accelerate this process efficiently for massive production. Nonetheless, these approaches heavily rely on the precision of camera parameters, which are susceptible to fluctuations over extended durations of driving.

(3) **Pure-network-based methods:** Regardless of 2D-3D methods or 3D-2D methods, both techniques introduce inherit inductive bias contained in geometric projection. In contrast, some methods tend to ultilize neural networks for the implicit representation of camera projection relationships. A lot of BEV map segmentation works [55, 56, 94] utilize either multi-layer perceptron or transformer [99] architecture to model the 3D-2D projection implicitly. VPN [94] introduces view relation module—a Multilayer Perceptron (MLP) for producing map-view features by processing inputs from all views, thus achieves the acquisition of a shared feature representation spanning various perspectives. HDMapNet [55] employs MLP architecture to execute

3

SUBMITTED TO IEEE TRANSACTIONS ON PATTERN ANALYSIS AND MACHINE INTELLIGENCE

8

the view transformation of feature maps. BEVSegFormer builds dense BEV queries, and directly predicts their 2D projection points from query feature through MLP, then update the query embedding using deformable attention. CVT [54] incorporate image features with camera-aware position embedding derived from the camera intrinsic and extrinsic parameters, and introduces a cross-view attention module to produce map-view representation. Some methods do not explicitly construct BEV features. PETR [48] integrates 3D positional embedding, derived from camera parameters, into 2D multi-view features. This integration empowers sparse queries to directly interact with 3D position-aware image features through the vanilla cross attention.

3.1.3 Discussion on BEV and perspective methods

At the very beginning of camera-only 3D perception, the main focus is how to predict 3D object localization from perspective view, a.k.a. 2D space. It is because 2D perception is well developed at that stage [1, 2, 100, 101], and how to equip a 2D detector with the ability to perceive 3D scene becomes mainstream methods [62, 81, 82, 102]. Later, some research reached to BEV representation, since under this view, it is easy to tackle the problem where objects with the same size in 3D space have very different size on image plane due to the distance to camera. This series of work [43, 46, 65, 86, 89] either predict depth information or utilize 3D prior assumption to compensate the loss of 3D information in camera input. While recent BEV-based methods [3, 4, 5, 47, 49, 88, 103] has taken the 3D perception world by storm, it is worth noticing that this success has been beneficial from mainly three parts. The first reason is the trending nuScenes dataset [7], which has multi-camera setting and it is very suitable to apply multi-view feature aggregation under BEV. The second reason is that most camera-only BEV perception methods have gained a lot of help from LiDAR-based methods [44, 45, 67, 83, 84, 104, 105] in form of detection head and corresponding loss design. The third reason is that the long-term development of monocular methods [81, 82, 102] has flourished BEV-based methods a good starting point in form of handling feature representation in the perspective view. The core issue is how to reconstruct the lost 3D information from 2D images. To this end, BEV-based methods and perspective methods are two different ways to resolve the same problem, and they are not excluding each other.

3.2 BEV LIDAR

3.2.1 General Pipeline

Fig. 4 depicts the general pipeline for BEV LiDAR perception. The extracted point cloud features are transformed into BEV feature maps. The common detection heads generate 3D prediction results. In terms of the feature extraction part, there are mainly two branches to convert point cloud data into BEV representation. According to the pipeline order, we term these two options as pre-BEV and post-BEV respectively, indicating whether the input of backbone network is from 3D representation or BEV representation.

3.2.2 Pre-BEV Feature Extraction

Besides point-based methods processing on the raw point cloud, voxel-based methods voxelize points into discrete

grids, which provides a more efficient representation by discretizing the continuous 3D coordinate. Based on the discrete voxel representation, 3D convolution or 3D sparse convolution [118, 119] can be used to extract point cloud features. We use $Y_{j,c'}$ to represent the *j*-th voxel output *Y* at output channel *c'*, and $X_{i,c}$ to represent the *i*-th voxel input *X* at input channel *c*. A normal 3D convolutional operation can be described as:

$$Y_{j,c'} = \sum_{i \in P(j)} \sum_{c} W_{k,c,c'} X_{i,c},$$
(9)

where P(j) denotes a function for obtaining the input index i and the filter offset, and $W_{k,c,c'}$ denotes filter weight with kernel offset k. For sparse input \tilde{X} and output \tilde{Y} , we can rewrite Eqn. 9 into 3D sparse convolution:

$$\tilde{Y}_{j,c'} = \sum_{k} \sum_{c} W_{k,c,c'} \tilde{X}_{R_{k,j},k,c},$$
(10)

where $R_{k,j}$ denotes a matrix that specifies the input index *i* given the kernel offset *k* and the output index *j*. Most stateof-the-art methods normally utilize 3D sparse convolution to conduct feature extraction. The 3D voxel features can then be formatted as a 2D tensor in BEV by densifying and compressing the height axis.

VoxelNet [44] stacks multiple voxel feature encoding (VFE) layers to encode point cloud distribution in a voxel as a voxel feature. Given $\mathbf{V} = {\mathbf{p_i} = [x_i, y_i, z_i, r_i]^T}_{i=1...n}$ as $n \leq N$ points inside a non-empty voxel, where x_i, y_i, z_i are coordinates in 3D space, r_i is reflectance, N is the maximal number of points, and the centroid of $\mathbf{V}(v_x, v_y, v_z)$ is the local mean of all points, the feature of each point is calculated by:

$$f_i = FCN([x_i, y_i, z_i, r_i, x_i - v_x, y_i - v_y, z_i - v_z]^T).$$
(11)

FCN is the composition of a linear layer, a batch normalization, and an activation function. Feature of the voxel is the element-wise max-pooling of all f_i of V. A 3D convolution is applied to further aggregate local voxel features. After merging the dimension of channel and height, the feature maps, which are transformed implicitly into BEV, are processed by a region proposal network (RPN) to generate object proposals. SECOND [84] introduces sparse convolution in processing voxel representation to reduce training and inference speed by a large margin. CenterPoint [67], which is a powerful center-based anchor-free 3D detector, also follows this detection pattern and becomes a baseline method for 3D object detection.

PV-RCNN [66] combines point and voxel branches to learn more discriminative point cloud features. Specifically, high-quality 3D proposals are generated by the voxel branch, and the point branch provides extra information for proposal refinement. SA-SSD [106] designs an auxiliary network, which converts the voxel features in the backbone network back to point-level representations, to explicitly leverage the structure information of the 3D point cloud and ease the loss in downsampling. Voxel R-CNN [108] adopts 3D convolution backbone to extract point cloud feature. A 2D network is then applied on the BEV to provide object proposals, which are refined via extracted features. It achieves comparable performance with pointbased methods. Object DGCNN [109] models the task of 3D

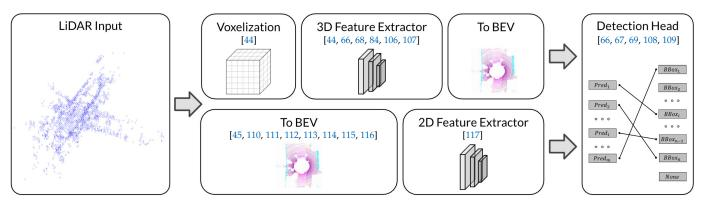


Fig. 4: The general pipeline of BEV LiDAR perception. There are mainly two branches to convert point cloud data into BEV representation. The upper branch extracts point cloud features in 3D space, providing more accurate detection results. The lower branch extracts BEV features in 2D space, providing more efficient networks.

object detection as message passing on a dynamic graph in BEV. After transforming point cloud into BEV feature maps, predicted query points collect BEV features from key points iteratively. VoTr [107] introduces Local Attention, Dilated Attention, and Fast Voxel Query to enable attention mechanism on numerous voxels for large context information. SST [68] treats extracted voxel features as tokens and then applies Sparse Regional Attention and Region Shif in the non-overlapping region to avoid downsampling for voxelbased networks. AFDetV2 [69] formulates a single-stage anchor-free network by introducing a keypoint auxiliary supervision and multi-task head.

3.2.3 Post-BEV Feature Extraction

As voxels in 3D space are sparse and irregular, applying 3D convolution is inefficient. For industrial applications, operators such as 3D convolution may not be supported; suitable and efficient 3D detection networks are desirable.

MV3D [110] is the first method to convert point cloud data into a BEV representation. After discretizing points into the BEV grid, the features of height, intensity, and density are obtained according to points in the grid to represent grid features. As there are many points in a BEV grid, in this processing, the loss of information is considerable. Other works [111, 112, 113, 114, 115, 116] follow the similar pattern to represent point cloud using the statistic in a BEV grid, such as the maximum height and mean of intensity.

PointPillars [45] first introduces the concept of pillar, which is a special type of voxel with unlimited height. It utilizes a simplified version of PointNet [104] to learn a representation of points in pillars. The encoded features can then be processed by standard 2D convolutional networks and detection heads. Though the performance of PointPillars is not as satisfactory as other 3D backbones, it and its variants enjoy high efficiency and thus are suitable for industrial applications.

3.2.4 Discussion

The point cloud data are directly processed by the neural network, as does in [120, 121]. The neighborhood relationship among points is calculated in the continuous 3D space. This brings extra time consumption and limits the receptive field of the neural network. Recent works [44, 84] utilize discrete grids to represent point cloud data; convolutional operations are adopted to extract features. However, converting point cloud data into any form of representation inevitably causes the loss of information. State-of-the-art methods in pre-BEV feature extraction utilize voxels with fine-grained size, preserving most of the 3D information from point cloud data and thus beneficial for 3D detection. As a trade-off, it requires high memory consumption and computational cost. Transforming point cloud data directly into BEV representation avoids complex operation in the 3D space. As the height dimension is compressed, a great loss of information becomes inevitable. The most efficient method is to represent the BEV feature map using statistics, and yet it provides inferior results. Pillar-based methods [45] balance performance and cost, and become a popular choice for industrial applications. How to deal with the tradeoff between performance and efficiency becomes a vital challenge for LiDAR-based applications.

9

3.3 BEV Fusion

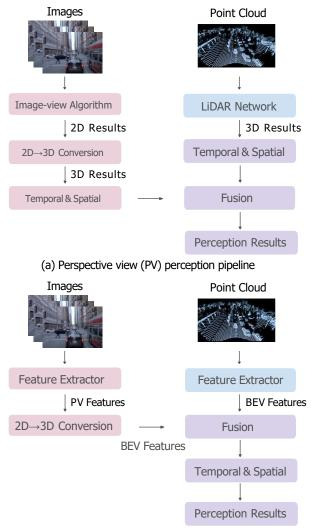
3.3.1 General Pipeline

Inverse perspective mapping (IPM) [122] is proposed to map pixels onto the BEV plane using the geometric constraint of the intrinsic and extrinsic matrix of cameras. Despite its inaccuracy due to the flat-ground assumption, it provides the possibility that images and point clouds can be unified in BEV. Lift-splat-shoot (LSS) [57] is the first method to predict depth distribution of image features, introducing neural networks to learn the ill-posed camera-to-lidar transformation problem. Other works [4, 123] develop different method to conduct view transformation. Given the view transformation methods from perspective view to BEV, Fig. 5b shows the general pipeline for fusing image and point cloud data. Modal-specific feature extractors are used to extract features in perspective view and BEV separately. After transforming to the representations in BEV, feature maps from different sensors are fused. The temporal and ego-motion information can be introduced in the BEV representation as well.

3.3.2 LiDAR-camera Fusion

Concurrently, two works with the same name BEVFusion [5, 88] explore fusion in BEV from different directions. As camera-to-lidar projection [73, 124] throws away the semantic density of camera features, BEVFusion [5] designs

SUBMITTED TO IEEE TRANSACTIONS ON PATTERN ANALYSIS AND MACHINE INTELLIGENCE



(b) BEV perception pipeline (BEV Fusion)

Fig. 5: Two typical pipeline designs for BEV fusion algorithms, applicable to both academia and industry. The main difference lies in 2D to 3D conversion and fusion modules. In the PV perception pipeline (a), results of different algorithm are first transformed into 3D space, then fused using prior or hand-craft rules. The BEV perception pipeline (b) first transforms PV features to BEV, then fuses features to obtain the ultimate predictions, thereby maintaining most original information and avoiding hand-crafted design.

an efficient camera-to-BEV transformation method, which efficiently projects camera features into BEV, and then fuses it with lidar BEV features using convolutional layers. BEV-Fusion [88] regards the BEV fusion as a robustness topic to maintain the stability of the perception system. It encodes camera and lidar features into the same BEV to ensure the independence of camera and lidar streams. This design enables the perception system to maintain stability against sensor failures.

Apart from BEVFusion [5, 88], UVTR [123] represents different input modalities in modal-specific voxel spaces without height compression to avoid the semantic ambiguity and enable further interactions. Image voxel space is constructed by transforming the image feature of each view to the predefined space with depth distribution generated for each image. Point voxel space is constructed using common 3D convolutional networks. Cross-modality interaction is then conducted between two voxel spaces to enhance modal-specific information.

3.3.3 Temporal Fusion

Temporal information plays an important role in inferring the motion state of objects and recognizing occlusions. BEV provides a desirable bridge to connect scene representations in different timestamps, as the central location of the BEV feature map is persistent to ego car. MVFuseNet [125] utilizes both BEV and range view for temporal feature extraction. Other works [53, 63, 64] use ego-motion to align the previous BEV features to the current coordinates, and then fuse the current BEV features to obtain the temporal features. BEVDet4D [64] fuses the previous feature maps with the current frame using a spatial alignment operation followed by a concatenation of multiple feature maps. BEV-Former [4] and UniFormer [126] adopt a soft way to fusion temporal information. The attention module is utilized to fuse temporal information from previous BEV feature maps and previous frames, respectively. Concerning the motion of ego car, locations for the attention module to attend among representations of different timestamps are also corrected by the ego-motion information.

3.3.4 Discussion

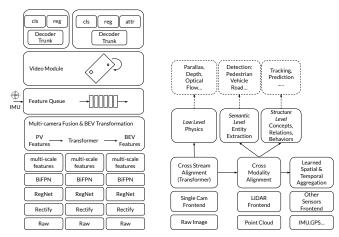
As images are in perspective coordinate and point clouds are in 3D coordinate, spacial alignment between two modalities becomes a vital problem. Though it is easy to project point cloud data onto image coordinates using geometric projection relationships, the sparse nature of point cloud data makes extracting informative features difficult. Inversely, transforming images in perspective view into 3D space would be an ill-posed problem, due to the lack of depth information in perspective view. Based on prior knowledge, previous work such as IPM [122] and LSS [57] make it possible to transform information in the perspective view into BEV, providing a unified representation for multisensor and temporal fusion.

Fusion in the BEV space for lidar and camera data provides satisfactory performance for the 3D detection task. Such a method also maintains the independence of different modalities, which provides the opportunity to build a more robust perception system. For temporal fusion, representations in different timestamps can be directly fused in the BEV space by concerning ego-motion information. Compensation for ego-motion is easy to obtain by monitoring control and motion information, as the BEV coordinate is consistent with the 3D coordinate. With the concern of robustness and consistency, BEV is an ideal representation for multi-sensor and temporal fusion.

3.4 Industrial Design of BEV Perception

Recent years have witnessed trending popularity for BEV perception in the industry. In this section, we describe the architecture design for BEV perception on a system level.

Fig. 5 depicts two typical paradigms for sensor fusion in the industrial applications. Prior to BEV perception research,



(a) Video predictor with vision input only [6]

(b) Multi-modality input with various perception tasks [127]

Fig. 6: BEV architecture comparison from industry solutions. These paradigms follow similar workflow as illustrated in Fig. 5b. There are slight differences in each design. Fig. 6a from Tesla [6] takes vision as main input and incorporates video module, while Fig. 6b from Horizon [127] embraces multi-modality to tackle multiple perception tasks.

most autonomous driving companies construct the perception system based on perspective view inputs. As shown in Fig. 5a, in the perspective view (PV) pipeline, LiDAR tracks provide 3D results directly, while image-based 3D results are converted from 2D results via geometry prior. Then the predictions from images and LiDAR are fused through hand-crafted approaches. On the contrary, BEV based methods, as illustrated in Fig. 5b, perform featurelevel 2D to 3D transformation and integrate features instead of the direct detection outputs from different modalities, leading to less hand-crafted design and more robustness.

Fig. 6 summarizes various BEV perception architecture proposed by corporations around the globe. The detailed model/input options are described in Sec. D of Appendix. Note that all the information presented in this survey are collected from public resource; comparison and analysis among different plans are based on facts. The BEV fusion architectures in Fig. 6 follow the pipeline as depicted in Fig. 5b, consisting of input data, feature extractor, PV to BEV transformation, feature fusion module, temporal & spatial module and prediction head. We elaborate on each module in details below.

3.4.1 Input Data

BEV based perception algorithms support different data modalities, including camera, LiDAR, Radar, IMU and GPS. Camera and LiDAR are the main perception sensors for autonomous driving. Some products use camera only as the input sensor, e.g., Tesla [6], PhiGent [128], Mobileye [129]. The others adopt a suite of camera and LiDAR combination, e.g., Horizon [127], HAOMO [130]. Note that IMU and GPS signals are often adopted for sensor fusion plans [6, 127, 130], as do in Tesla and Horizon, etc.

3.4.2 Feature Extractor

The feature extractor serves as transforming raw data to appropriate feature representations, and this module often consists of backbone and neck. There are different selections for backbone and neck. For instance, ResNet [117] in HAOMO [130] and RegNet [131] in Tesla [6] can be employed as the image backbone. The neck could be FPN [132] from HAOMO [130], BiFPN [133] from Tesla [6], etc. As for the point cloud input, pillar based option from HAOMO [130] or voxel based choice from Mobileye [129] are ideal candidates for the backbone.

11

3.4.3 PV to BEV Transformation

There are mainly four approaches to perform view transformation in industry: (a) Fixed IPM. Based on the flat ground assumption, a fixed transformation can project PV feature to BEV space. Fixed IPM projection handles ground plane well. However, it is sensitive to vehicle jolting and road flatness. (b) Adaptive IPM utilizes the extrinsic parameters of SDV, which are obtained by some pose estimation approaches, and projects features to BEV accordingly. Although adaptive IPM is robust to vehicle pose, it still hypothesizes on the flat ground assumption. (c) Transformer based BEV transformation employs dense transformer to project PV feature into BEV space. Such data driven transformation-based methods are widely adopted by Tesla, Horizon, HAOMO. (d) ViDAR is first proposed in early 2018 by Waymo and Mobileye in parallel at different venues [13, 129], to indicate the practice of using pixel-level depth to project PV feature to BEV space based on camera or vision inputs, resembling the representation form as does in LiDAR. The term ViDAR is equivalent to the concept of pseudo-LiDAR presented in most academic literature. Equipped With ViDAR, one can transform images and subsequently features into point cloud directly. Then point cloud based methods can be applied to get BEV features. We have seen many ViDAR applications [6, 13, 129, 134, 135] recently, e.g., Tesla, Mobileye, Waymo, Toyota, etc. Overall, the options of Transformer and ViDAR are most prevailing in industry.

3.4.4 Fusion Module

The alignment among different camera sources has been accomplished in the previous BEV transformation module. In the fusion unit, they step further to aggregate BEV features from camera and LiDAR. By doing so, features from different modalities are ultimately integrated into one unified form.

3.4.5 Temporal & Spatial Module

By stacking BEV features temporally and spatially, a feature queue can be constructed. The temporal stack pushes and pops a feature blob every fixed time, while the spatial stack does it every fixed distance. After fusing feature in these stacks into one form, they can obtain a spatial-temporal BEV feature, which is robust to occlusion [6, 130]. The aggregation module can be in form of 3D convolution, RNN or Transformer. Based on the temporal module and vehicle kinematics, one can maintain a large BEV feature map surrounding ego vehicle and update the feature map locally, as does in the spatial RNN module from Tesla [6].

3.4.6 Prediction Head

In BEV perception, the multi-head design is widely adopted. Since BEV feature aggregates information from all sensors,

SUBMITTED TO IEEE TRANSACTIONS ON PATTERN ANALYSIS AND MACHINE INTELLIGENCE

12

all 3D detection results are decoded from BEV feature space. In the meanwhile, PV results are also decoded from the corresponding PV features in some design. The prediction results can be classified into three categories [127]: (a) **Low level results** are related to physics constrains, such as optical flow, depth, etc. (b) **Entity level results** include concepts of objects, i.e., vehicle detection, laneline detection, etc. (c) **Structure level results** represent relationship between objects, including object tracking, motion prediction, etc.

4 EMPIRICAL EVALUATION AND RECIPE

In this section, we summarize the bag of tricks and the most useful practices to achieve top results on various benchmarks. This is based on our contest entries to Waymo Open Challenge 2022, namely BEVFormer++ built on top of BEV-Former [4] for camera-only detection and Voxel-SPVCNN derived from SPVCNN [83] for LiDAR segmentation. These practical experiences can serve as a reference to seamlessly integrate into other BEV perception models and evaluate the efficacy. We present practical experiences related to data augmentation, BEV encoder, loss selection in the following content, and place additional practical experiences regarding detection head design, model ensemble, post-processing in Sec. E of Appendix.

4.1 Data Augmentation

Data augmentation plays a crucial role in enhancing the robustness and generalization capabilities of perception models. By synthetically expanding the diversity of the training dataset, we can improve the model's ability to handle variations in real-world scenarios. Certain non-affine transformations are challenging to apply for data augmentation for images or BEV space. For instance, methodologies like copy-paste and Mosaic are problematic due to their potential to cause misalignment between image semantics and 3D spatial information.

4.1.1 BEV Camera (Camera-only) Detection

Common data augmentations on images for 2D recognition tasks are applicable for the tasks of camera based BEV perception. In general, we can divide augmentations into static augmentation involving color variation alone and spatial transformation moving pixels around. Augmentations based on color variation are directly applicable. For augmentations involving spatial transformation, apart from ground truth transformed accordingly, calibration in camera parameter is also necessary. Common augmentations adopted in recent camera-only methods are color jitter, flip, resize, rotation, crop, and Grid Mask.

In BEVFormer++, color jitter, flip, multi-scale resize and grid mask are employed. The input image is scaled by a factor between 0.5 and 1.2, flipped by a ratio of 0.5; the maximum 30% of total area is randomly masked with square masks. Notably, there are two ways for flipping images in BEV perception, which we refer to as image-level flipping and BEV-level flipping. During image-level flipping, we flip the image and adjust camera intrinsic parameters, while camera extrinsic parameters and GT boxes remain unchanged. This preserves the 3D-to-2D projection

relationship. Note that image-level flipping only enhances 2D feature extraction without exerting any influence on the subsequent modules associated with BEV. During BEV-level flipping, we flip the image and rearrange multi-view images symmetrically, such as switching the front-left camera to the front-right. Overlapped area coherence is preserved. Camera intrinsic parameters stay constant, while extrinsic parameters are adjusted, and GT boxes on the BEV plane are flipped. BEV-level flipping boosts the entire BEV perception model. BEV-level flipping is adopted in BEVFormer++. Related ablation study is described in Tab. 4 ID 6 experiment, indicating that data augmentation plays a vital role in improving 3D model's performance. Since BEVFormer [4] employs sequence input, it ensures that the transformation is consistent for each frame of the sequence after input augmentation.

4.1.2 LiDAR Segmentaion

Different from the task of detection, heavy data augmentation can be applied in the task of segmentation, including random rotation, scaling, flipping, and point translation. For random rotation, an angle is picked from the range of $[0, 2\pi)$, rotation is applied to every point on the *x-y* plane. A scale factor is chosen from the range of [0.9, 1.1], and then multiplied on the point cloud coordinate. Random flipping is conducted along *X* axis, *Y* axis, or both *X* and *Y* axes. For random translation, offsets for each axis are sampled separately from a normal distribution with a mean of 0 and a standard deviation of 0.1.

Besides coordinates and reflectance, extra information can be utilized to boost model performance. Painting [73, 124] is a common technique to enhance point cloud data with image information. For unlabeled image data, by projecting point cloud labels onto corresponding images and densifying the sparse annotations, semantic labels on images are obtained from annotated point cloud data. An image model is trained to provide 2D semantic segmentation results. Then, predicted semantic labels are painted as one-hot vectors to point cloud data as additional channels to represent semantic information from images. Besides, temporal information can also be used, as datasets in autonomous driving are usually collected sequentially. Past consecutive frames are concatenated with the current frame. An additional channel is appended to represent the relative time information of different frames. To reduce the number of points, a small voxelization network is applied. Then, voxels treated as points are served as input to our models.

As shown in Tab. 5 ID 1, heavy data augmentation brings an improvement of mIoU of 0.4. By introducing information from images and previous frames, gains in model performance are 0.5 and 0.8 mIoU, respectively (Tab. 5 ID 5 & 6). It indicates that extra information, especially temporal information, is beneficial for the per-point classification task.

4.2 BEV Encoder

4.2.1 BEV Camera: BEVFormer++

BEVFormer++ has multiple encoder layers, each of which follows the conventional structure of transformers [99], except for three tailored designs, namely BEV queries, spatial cross-attention, and temporal self-attention. Specifically,

SUBMITTED TO IEEE TRANSACTIONS ON PATTERN ANALYSIS AND MACHINE INTELLIGENCE

13

TABLE 4: **BEV camera detection track.** Ablation studies on val set with improvements over BEVFormer [4], i.e., BEVFormer++. Some results are only reported as L1/mAPH on *car* category with *iou* \geq 0.5. DeD (Deformable DETR head). FrA (FreeAnchor head). CeP (Centerpoint head). ConvO (Conv offsets in Temporal Self Attention (TSA)). DE (Deformable view Encoder). CoP (Corner Pooling). DA (2D Auxiliary loss). GR (Global location regression). MS (Multi-Scale), FL (filp), SL (Smoooth L1 Loss), EMA (Exponential Moving Average), SB (Sync BN), 2BS (2x BEV Scale), LLW (Leanable Loss Weight), LS (Label Smoothing), LE (LET-IoU based Assignment) and TTA(Test Time Augmentation). DS (Dataset). The mini dataset contains 1/5 training data. *denotes the model is trained with 24 epochs, otherwise with 12 epochs.

ID	DeD	FrA	CeP	ConvO	DE	CoP	DA	GR	MS	FL	SL	EMA	SB	2BS	LLW	LS	LE	TTA	Backbone	DS	LET- mAPL	LET- mAPH	L1/ mAPH
0 1 2 3 4 5 6 7 8 9	<<<<<<<<<<<<<<<<<<<<<<<<<<<<<<<<<<<<<<			 ✓	V	V	V	V	V	V	V	V	√		V				R101 R101 R101 R101 R101 R101 R101 R101	mini mini mini mini mini mini mini mini	34.6 35.9 36.1 35.6 36.2 35.4	46.1 48.1 48.1 46.9 48.1 47.2	25.5 25.6 25.9 26.0 25.4 27.2 26.8 27.3 26.2 25.6
9 10 11 12 13 14* 15*	~~~~~~			√ √	√ √	√ √	√ √	√ √	√ √	√ √	✓ ✓	√ √	√ √	✓ ✓ ✓	√	V	V	V	R101 R101 R101 R101 R101 SwinL SwinL	mini mini mini mini mini mini	- 36.0 34.7 - 40.0 44.7	46.7 44.2 55.6 60.8	25.5 26.5 37.5 51.9 55.5
16 17		\checkmark															\checkmark		R101 R101	mini mini	35.9 36.3	49.9 51.1	45.9 46.6
18			\checkmark																R101	mini	34.0	47.9	43.5
19 20 21 22	\checkmark	\checkmark	√		\checkmark	\checkmark	\checkmark	$\begin{array}{c} \checkmark \\ \checkmark \\ \checkmark \\ \checkmark \\ \checkmark \end{array}$	$\begin{array}{c} \checkmark \\ \checkmark \\ \checkmark \\ \checkmark \\ \checkmark \end{array}$	$\begin{array}{c} \checkmark \\ \checkmark \\ \checkmark \\ \checkmark \\ \checkmark \\ \checkmark \end{array}$	$\begin{array}{c} \checkmark \\ \checkmark \\ \checkmark \\ \checkmark \\ \checkmark \\ \checkmark \end{array}$	\checkmark	\checkmark	\checkmark			~		SwinL SwinL SwinL SwinL	full full full full	48.4 47.2 47.6 41.9	64.8 61.2 61.4 54.6	60.4 56.8 57.0 48.2

TABLE 5: **BEV LiDAR segmentation track.** Ablation studies on val set with improvements over SPVCNN [83], i.e., Voxel-SPVCNN. Aug (heavy data augmentation). Arch (adjustments on model architecture). TTA (test-time augmentation). Painting (one-hot painting from image semantic segmentation). Temporal (multi-frame input). V-SPV (Voxel-SPVCNN). Expert (ensemble with more expert models). Post (post-processing techniques including object-level refinement and segmentation with tracking).

ID	Aug	Loss	Arch	TTA	Painting	Temporal	V-SPV	Ensemble	Expert	Post	mIoU
0											67.4
1	\checkmark										67.8
2	\checkmark	\checkmark									68.4
3	\checkmark	\checkmark	\checkmark								69.6
4	\checkmark	\checkmark	\checkmark	\checkmark							71.1
5	\checkmark	\checkmark	\checkmark	\checkmark	\checkmark						71.6
6	\checkmark	\checkmark	\checkmark	\checkmark	\checkmark	\checkmark					72.4
7	\checkmark				73.5						
8	\checkmark			74.2							
9	\checkmark		74.5								
10	\checkmark	75.4									

BEV queries are grid-shaped learnable parameters, which is designed to query features in BEV space from multi-camera views via attention mechanisms. Spatial cross-attention and temporal self-attention are attention layers working with BEV queries, which are used to lookup and aggregate spatial features from multi-camera images as well as temporal features from history BEV feature.

During inference, at timestamp t, we feed multi-camera images to the backbone network (e.g., ResNet-101 [117]), and obtain the features $F_t = \{F_t^i\}_{i=1}^{N_{view}}$ of different camera views, where F_t^i is the feature of the *i*-th view, N_{view} is the total number of camera views. At the same time, we preserve BEV features B_{t-1} at the prior timestamp t - 1. In each encoder layer, we first use BEV queries Q to query the temporal information from the prior BEV features B_{t-1} via the temporal self-attention. We then employ BEV queries Q to inquire about the spatial information from multicamera features F_t via the spatial cross-attention. After the feed-forward network [99], the encoder layer generates the refined BEV features, which is consequently the input of the next encoder layer. After six stacking encoder layers, unified BEV features B_t at current timestamp t are generated. Taking the BEV features B_t as input, the 3D detection head and map segmentation head predict the perception results such as 3D bounding boxes and semantic map.

To improve the feature quality contributing from BEV encoder, three main aspects are to be discussed as follows.

(a) 2D Feature Extractor. Techniques for improving backbone representation quality in 2D perception tasks are most

14

likely to improve presentation quality for BEV tasks as well. For convenience, in the image backbone we adopt feature pyramid that is widely used in most 2D perception tasks. As depicted in Tab. 4, the structural design of 2D feature extractor, e.g. state-of-the-art image feature extractor [136], global information interaction [137], multi-level feature fusion [132, 138] etc. all contribute to better feature representation for BEV perception. Apart from the structural design, auxiliary tasks supervising backbones are also important for the performance of BEV perception, which will be discussed in Sec. 4.3.1.

(b) View transformation. The transformation takes in image features and reorganizes them into BEV space. Hyper-parameters, including the image feature's sampling range and frequency, as well as BEV resolution are of vital importance for the performance of BEV perception. The sampling range decides how much of the viewing frustum behind an image will be sampled into BEV space. By default this range is equal to the effective range of LiDAR annotation. When efficiency is of higher priority, the upper z-axis part of the viewing frustum can be compromised since it only contains unimportant information such as sky in most cases. The sampling frequency decides the utility of image features. Higher frequency ensures the model to accurately sample corresponding image features for each BEV location with the cost of higher computation. BEV resolution decides the representation granularity of the BEV feature, where each feature can be accurately traced back to a grid in the world coordinates. High resolution is required for better representation of small scale objects such as traffic lights and pedestrians. Related experiments are depicted in Tab. 4 ID 2&3. In view transformation, feature extraction operations, e.g. convolution block or Transformer block are also present in many BEV perception networks. Adding better feature extraction sub-networks in the BEV space can also improve the BEV perception performance.

(c) Temporal BEV fusion. Given the structure of BEV feature, temporal fusion in BEV space often leverages egocar pose information to align temporal BEV features. However, other agents' movements are not modeled explicitly in this alignment process and it requires additional learning by the model. As a result, to enhance fusion on features of other moving agents, it is reasonable to increase the perception range of cross-attention as we perform temporal fusion. For instance, we might enlarge the kernel size of attention offset in the deformable attention module or use global attention. Related improvements can be observed in Tab. 4 ID 1.

4.2.2 BEV LiDAR: Voxel-SPVCNN

Existing 3D perception models are not ideal to recognize small instances due to the coarse voxelization and aggressive downsampling. SPVCNN [83] utilizes Minkowski U-Net [119] in the voxel-based branch. To preserve point cloud resolution, an extra point-based branch without downsampling is used. Features of the point-based and voxel-based branches would be propagated to each other at different stages of the network.

We propose Voxel-SPVCNN by making two effective modifications to the original SPVCNN [83]. Compared to simply performing voxelization on the raw input feature, a lightweight 3-layer MLP is applied to extract point features and then the voxelization process is applied. Besides, the input of the point-based branch is replaced by the voxel-aspoint branch. The network structure of this branch is still a MLP; but the input is replaced as voxels. Voxel-SPVCNN is more efficient, as computation on the point-based branch is greatly reduced, especially in the case where the input is multi-scan point cloud. The change of model architecture brings an improvement of 1.1 mIoU (see Tab. 5 ID 7).

4.3 Loss

4.3.1 BEV Camera-only Detection

One of the versatile benefits from BEV feature representation is to enable models to be trained with losses proposed in both 2D and 3D object detection. As reported in Tab. 4 ID 16-20, when leveraging different head design, we conclude that the corresponding losses could be transferred with minimum modification, e.g. a tuning in the loss weight.

Apart from the training loss for 3D target, auxiliary loss plays an important role in Camera-only BEV detection. One type of auxiliary loss is to add 2D detection loss on top of 2D feature extractors. Such supervision enhances the localization on 2D image feature, which in turn contributes to 3D representations provided by view transformation in BEV perception. One example of utilizing such auxiliary loss can be observed in Tab. 4 ID 4. Another type of auxiliary loss is depth supervision [49]. When utilizing ground truth depth generated from LiDAR systems, the implicit depth estimation capability of BEV perception can be improved to obtain accurate 3D object localization. Both of these auxiliary tasks can be applied during training to improve performance. As a side note, 2D detection or depth pretrained backbone are commonly adopted as initialization weights [4, 85].

4.3.2 LiDAR segmentation

Instead of a conventional cross-entropy loss, Geo loss [139] and Lovász loss [140] are utilized to train all models. To have a better boundary of different classes, Geo loss has a strong response to the voxels with rich details. Lovász loss serves as a differentiable intersection-over-union (IoU) loss to mitigate the class imbalance problem. It improves the model performance by 0.6 mIoU as shown in Tab. 5 ID 2.

5 CONLUSION

In this survey, we conduct a thorough review on BEV perception in recent years and provide a practical recipe according to our analysis in BEV design pipeline. Grand challenges and future endeavors could be: (a) how to devise a more accurate depth estimator; (b) how to better align feature representations from multiple sensors in a novel fusion mechanism; (c) how to design a parameter-free network such that the algorithm performance is free to pose variation or sensor location, achieving better generalization ablity across various scenarios; and (d) how to incorporate the successful knowledge from foundation models to facilitate BEV perception. More detailed discussion could be found in the Appendix. We hope this survey can benefit the community and be an insightful guidebook for later research in 3D perception.

SUBMITTED TO IEEE TRANSACTIONS ON PATTERN ANALYSIS AND MACHINE INTELLIGENCE

AUTHOR CONTRIBUTIONS

H. Li, J. Dai and L. Lu lead the project, provide mentorship and allocate resources across task tracks. H. Li, W. Wang, L. Lu drafted the main outline of the project, worked on a preliminary version of the manuscript, supervised key milestones of the project. In Waymo Open Challenge 2022, H. Deng, H. Tian, J. Yang and X. Jia served as team lead. C. Sima, H. Wang, J. Zeng, Z. Li, L. Chen and T. Li are core members during the Challenge, implementing ideas, running experiments, responsible for key outputs of each track. Y. Li is in charge of the whole data processing team. Y. Gao implemented the model ensemble part. For survey writing, J. Zeng wrote the 3D preliminary section. E. Xie wrote and revised the dataset and evaluation part. J. Xie completed the toolbox for bag of tricks. S. Liu and J. Shi oversaw the project from their inception. D. Lin advised on general picture of the research and gave additional comment on the manuscript. Y. Qiao was the primary consultant, eliciting key goals and tracking progress.

REFERENCES

- S. Ren, K. He, R. Girshick, and J. Sun, "Faster R-CNN: Towards real-time object detection with region proposal networks," *IEEE Transactions on Pattern Analysis and Machine Intelligence*, vol. 39, no. 6, pp. 1137–1149, 2017.
- [2] K. He, G. Gkioxari, P. Dollár, and R. Girshick, "Mask R-CNN," in CVPR, 2017.
- [3] E. Xie, Z. Yu, D. Zhou, J. Philion, A. Anandkumar, S. Fidler, P. Luo, and J. M. Alvarez, "M²BEV: Multi-camera joint 3d detection and segmentation with unified birdseye view representation," arXiv preprint arXiv:2204.05088, 2022.
- [4] Z. Li, W. Wang, H. Li, E. Xie, C. Sima, T. Lu, Q. Yu, and J. Dai, "BEVFormer: Learning bird's-eye-view representation from multi-camera images via spatiotemporal transformers," *arXiv preprint arXiv:2203.17270*, 2022.
- [5] Z. Liu, H. Tang, A. Amini, X. Yang, H. Mao, D. Rus, and S. Han, "BEVFusion: Multi-task multi-sensor fusion with unified bird's-eye view representation," *arXiv preprint arXiv*:2205.13542, 2022.
- [6] (2021) Tesla AI Day. [Online]. Available: https://www. youtube.com/watch?v=j0z4FweCy4M
- [7] H. Caesar, V. Bankiti, A. H. Lang, S. Vora, V. E. Liong, Q. Xu, A. Krishnan, Y. Pan, G. Baldan, and O. Beijbom, "nuscenes: A multimodal dataset for autonomous driving," in *CVPR*, 2020.
- [8] P. Sun, H. Kretzschmar, X. Dotiwalla, A. Chouard, V. Patnaik, P. Tsui, J. Guo, Y. Zhou, Y. Chai, B. Caine, V. Vasudevan, W. Han, J. Ngiam, H. Zhao, A. Timofeev, S. Ettinger, M. Krivokon, A. Gao, A. Joshi, Y. Zhang, J. Shlens, C. Zhifeng, and D. Anguelov, "Scalability in perception for autonomous driving: Waymo open dataset," in CVPR, 2020.
- [9] H. Chen, P. Wang, F. Wang, W. Tian, L. Xiong, and H. Li, "EPro-PnP: Generalized end-to-end probabilistic perspective-n-points for monocular object pose estimation," in *CVPR*, 2022.
- [10] T. Wang, J. Pang, and D. Lin, "Monocular 3d object detection with depth from motion," arXiv preprint arXiv:2207.12988, 2022.
- [11] A. Geiger, P. Lenz, and R. Urtasun, "Are we ready for autonomous driving? the kitti vision benchmark suite," in CVPR, 2012.
- [12] B. Wilson, W. Qi, T. Agarwal, J. Lambert, J. Singh, S. Khandelwal, B. Pan, R. Kumar, A. Hartnett, J. K. Pontes, D. Ramanan, P. Carr, and J. Hays, "Argoverse 2:

Next generation datasets for self-driving perception and forecasting," in *Neural Information Processing Systems Track on Datasets and Benchmarks*, 2021.

- [13] (2020) Drago Anguelov Machine Learning for Autonomous Driving at Scale . [Online]. Available: https://youtu.be/BV4EXwlb3yo
- [14] A. Vaswani, N. Shazeer, N. Parmar, J. Uszkoreit, L. Jones, A. N. Gomez, Ł. Kaiser, and I. Polosukhin, "Attention is all you need," in *NeurIPS*, 2017.
- [15] A. Dosovitskiy, L. Beyer, A. Kolesnikov, D. Weissenborn, X. Zhai, T. Unterthiner, M. Dehghani, M. Minderer, G. Heigold, S. Gelly, J. Uszkoreit, and N. Houlsby, "An image is worth 16x16 words: Transformers for image recognition at scale," arXiv preprint arXiv:2010.11929, 2020.
- [16] K. Han, Y. Wang, H. Chen, X. Chen, J. Guo, Z. Liu, Y. Tang, A. Xiao, C. Xu, Y. Xu et al., "A survey on vision transformer," *IEEE transactions on pattern analysis* and machine intelligence, 2022.
- [17] K. He, X. Chen, S. Xie, Y. Li, P. Dollár, and R. Girshick, "Masked autoencoders are scalable vision learners," in *CVPR*, 2022.
- [18] A. Radford, J. W. Kim, C. Hallacy, A. Ramesh, G. Goh, S. Agarwal, G. Sastry, A. Askell, P. Mishkin, J. Clark, G. Krueger, and I. Sutskever, "Learning transferable visual models from natural language supervision," in *ICML*, 2021.
- [19] E. Arnold, O. Y. Al-Jarrah, M. Dianati, S. Fallah, D. Oxtoby, and A. Mouzakitis, "A survey on 3d object detection methods for autonomous driving applications," *IEEE Transactions on Intelligent Transportation Systems*, vol. 20, no. 10, pp. 3782–3795, 2019.
- [20] W. Liang, P. Xu, L. Guo, H. Bai, Y. Zhou, and F. Chen, "A survey of 3d object detection," *Multimedia Tools and Applications*, vol. 80, no. 19, pp. 29617–29641, 2021.
 [21] R. Qian, X. Lai, and X. Li, "3d object detection for
- [21] R. Qian, X. Lai, and X. Li, "3d object detection for autonomous driving: a survey," *Pattern Recognition*, p. 108796, 2022.
- [22] Y. Ma, T. Wang, X. Bai, H. Yang, Y. Hou, Y. Wang, Y. Qiao, R. Yang, D. Manocha, and X. Zhu, "Vision-centric bev perception: A survey," arXiv preprint arXiv:2208.02797, 2022.
- [23] J. Mao, S. Shi, X. Wang, and H. Li, "3d object detection for autonomous driving: A review and new outlooks," arXiv preprint arXiv:2206.09474, 2022.
- [24] M.-F. Chang, J. W. Lambert, P. Sangkloy, J. Singh, S. Bak, A. Hartnett, D. Wang, P. Carr, S. Lucey, D. Ramanan, and J. Hays, "Argoverse: 3d tracking and forecasting with rich maps," in *CVPR*, 2019.
- [25] X. Huang, P. Wang, X. Cheng, D. Zhou, Q. Geng, and R. Yang, "The apolloscape open dataset for autonomous driving and its application," *IEEE transactions on pattern analysis and machine intelligence*, vol. 42, no. 10, pp. 2702– 2719, 2019.
- [26] L. Chen, C. Sima, Y. Li, Z. Zheng, J. Xu, X. Geng, H. Li, C. He, J. Shi, Y. Qiao, and J. Yan, "PersFormer: 3d lane detection via perspective transformer and the openlane benchmark," arXiv preprint arXiv:2203.11089, 2022.
- [27] F. Yan, M. Nie, X. Cai, J. Han, H. Xu, Z. Yang, C. Ye, Y. Fu, M. B. Mi, and L. Zhang, "Once-3dlanes: Building monocular 3d lane detection," in *Proceedings of the IEEE/CVF Conference on Computer Vision and Pattern Recognition*, 2022, pp. 17143–17152.
- [28] J. Houston, G. Zuidhof, L. Bergamini, Y. Ye, L. Chen, A. Jain, S. Omari, V. Iglovikov, and P. Ondruska, "One thousand and one hours: Self-driving motion prediction dataset," in *Conference on Robot Learning*, 2020.
- [29] Q.-H. Pham, P. Sevestre, R. S. Pahwa, H. Zhan, C. H. Pang, Y. Chen, A. Mustafa, V. Chandrasekhar, and J. Lin, "A* 3d dataset: Towards autonomous driving in challeng-

This work is licensed under a Creative Commons Attribution-NonCommercial-NoDerivatives 4.0 License, For more information, see https://creativecommons.org/licenses/bv-nc-nd/4.0/

ing environments," in ICRA, 2020.

- A. Patil, S. Malla, H. Gang, and Y.-T. Chen, "The h3d [30] dataset for full-surround 3d multi-object detection and tracking in crowded urban scenes," in ICRA, 2019.
- [31] J. Behley, M. Garbade, A. Milioto, J. Quenzel, S. Behnke, C. Stachniss, and J. Gall, "SemanticKITTI: A Dataset for Semantic Scene Understanding of LiDAR Sequences," in ICCV, 2019.
- [32] J. Geyer, Y. Kassahun, M. Mahmudi, X. Ricou, R. Durgesh, A. S. Chung, L. Hauswald, V. H. Pham, M. Mühlegg, S. Dorn et al., "A2d2: Audi autonomous driving dataset," arXiv preprint arXiv:2004.06320, 2020.
- [33] N. Gählert, N. Jourdan, M. Cordts, U. Franke, and J. Denzler, "Cityscapes 3d: Dataset and benchmark for 9 dof vehicle detection," arXiv preprint arXiv:2006.07864, 2020.
- P. Xiao, Z. Shao, S. Hao, Z. Zhang, X. Chai, J. Jiao, [34] Z. Li, J. Wu, K. Sun, K. Jiang et al., "Pandaset: Advanced sensor suite dataset for autonomous driving," in IEEE International Intelligent Transportation Systems Conference, 2021.
- Y. Liao, J. Xie, and A. Geiger, "KITTI-360: A novel dataset [35] and benchmarks for urban scene understanding in 2d and 3d," arXiv preprint arXiv:2109.13410, 2021.
- Z. Wang, S. Ding, Y. Li, J. Fenn, S. Roychowdhury, [36] A. Wallin, L. Martin, S. Ryvola, G. Sapiro, and Q. Qiu, "Cirrus: A long-range bi-pattern lidar dataset," in ICRA, 2021.
- [37] J. Mao, M. Niu, C. Jiang, X. Liang, Y. Li, C. Ye, W. Zhang, Z. Li, J. Yu, C. Xu et al., "One million scenes for autonomous driving: Once dataset," arXiv preprint arXiv:2106.11037, 2021.
- [38] X. Weng, Y. Man, J. Park, Y. Yuan, D. Cheng, M. O'Toole, and K. Kitani, "All-In-One Drive: A Large-Scale Comprehensive Perception Dataset with High-Density Long-Range Point Clouds," arXiv, 2021.
- T. Wang, W. Ji, S. Chen, G. Chongjian, E. Xie, and P. Luo, [39] "DeepAccident: A large-scale accident dataset for multivehicle autonomous driving," 2022.
- [40]A. Dosovitskiy, G. Ros, F. Codevilla, A. Lopez, and V. Koltun, "Carla: An open urban driving simulator," in CoRL, 2017.
- [41]S. Song, S. P. Lichtenberg, and J. Xiao, "SUN RGB-D: A rgb-d scene understanding benchmark suite," in CVPR, 2015.
- [42] A. Dai, A. X. Chang, M. Savva, M. Halber, T. Funkhouser, and M. Nießner, "ScanNet: Richly-annotated 3d reconstructions of indoor scenes," in CVPR, 2017.
- [43] T. Roddick, A. Kendall, and R. Cipolla, "Orthographic feature transform for monocular 3d object detection," in *British Machine Vision Conference*, 2019. Y. Zhou and O. Tuzel, "Voxelnet: End-to-end learning for
- [44]point cloud based 3d object detection," in CVPR, 2018.
- A. H. Lang, S. Vora, H. Caesar, L. Zhou, J. Yang, and [45] O. Beijbom, "Pointpillars: Fast encoders for object detection from point clouds," in CVPR, 2019.
- C. Reading, A. Harakeh, J. Chae, and S. L. Waslander, [46] "Categorical depth distribution network for monocular 3d object detection," in CVPR, 2021.
- J. Huang, G. Huang, Z. Zhu, and D. Du, "BEVDet: High-[47] performance multi-camera 3d object detection in birdeye-view," arXiv preprint arXiv:2112.11790, 2021.
- [48]Y. Liu, T. Wang, X. Zhang, and J. Sun, "Petr: Position embedding transformation for multi-view 3d object detection," arXiv preprint arXiv:2203.05625, 2022.
- [49] Y. Li, Z. Ge, G. Yu, J. Yang, Z. Wang, Y. Shi, J. Sun, and Z. Li, "BEVDepth: Acquisition of reliable depth for multiview 3d object detection," arXiv preprint arXiv:2206.10092, 2022.
- [50] D. Rukhovich, A. Vorontsova, and A. Konushin, "Imvoxelnet: Image to voxels projection for monocular and

multi-view general-purpose 3d object detection," in IEEE/CVF Winter Conference on Applications of Computer Vision, 2022.

- [51] Y. Jiang, L. Zhang, Z. Miao, X. Zhu, J. Gao, W. Hu, and Y.-G. Jiang, "Polarformer: Multi-camera 3d object detection with polar transformers," arXiv preprint arXiv:2206.15398, 2022.
- [52] L. Reiher, B. Lampe, and L. Eckstein, "A sim2real deep learning approach for the transformation of images from multiple vehicle-mounted cameras to a semantically segmented image in bird's eye view," in IEEE 23rd International Conference on Intelligent Transportation Systems, 2020.
- [53] A. Hu, Z. Murez, N. Mohan, S. Dudas, J. Hawke, V. Badrinarayanan, R. Cipolla, and A. Kendall, "FIERY: Future instance prediction in bird's-eye view from surround monocular cameras," in ICCV, 2021.
- B. Zhou and P. Krähenbühl, "Cross-view transformers for [54] real-time map-view semantic segmentation," in CVPR, 2022.
- Q. Li, Y. Wang, Y. Wang, and H. Zhao, "Hdmapnet: An [55] online hd map construction and evaluation framework,' in ICRA, 2022.
- [56] A. Saha, O. Mendez, C. Russell, and R. Bowden, "Translating images into maps," in ICRA, 2022.
- J. Philion and S. Fidler, "Lift, splat, shoot: Encoding [57] images from arbitrary camera rigs by implicitly unprojecting to 3d," in ECCV, 2020.
- [58] S. Hu, L. Chen, P. Wu, H. Li, J. Yan, and D. Tao, "ST-P3: End-to-end vision-based autonomous driving via spatial-temporal feature learning," arXiv preprint arXiv:2207.07601, 2022.
- [59] N. Garnett, R. Cohen, T. Pe'er, R. Lahav, and D. Levi, "3dlanenet: end-to-end 3d multiple lane detection," in ICCV, 2019.
- [60] Y. B. Can, A. Liniger, D. P. Paudel, and L. Van Gool, "Structured bird's-eye-view traffic scene understanding from onboard images," in ICCV, 2021.
- [61] W.-C. Hung, H. Kretzschmar, V. Casser, J.-J. Hwang, and D. Anguelov, "Let-3d-ap: Longitudinal error tolerant 3d average precision for camera-only 3d detection," arXiv preprint arXiv:2206.07705, 2022.
- [62] T. Wang, Z. Xinge, J. Pang, and D. Lin, "Probabilistic and geometric depth: Detecting objects in perspective," in CoRL, 2022
- [63] Y. Zhang, Z. Zhu, W. Zheng, J. Huang, G. Huang, J. Zhou, and J. Lu, "BEVerse: Unified perception and prediction in birds-eye-view for vision-centric autonomous driving," arXiv preprint arXiv:2205.09743, 2022.
- J. Huang and G. Huang, "BEVDet4D: Exploit temporal [64] cues in multi-camera 3d object detection," arXiv preprint arXiv:2203.17054, 2022.
- [65] C. Yilun, S. Liu, X. Shen, and J. Jia, "Dsgn: Deep stereo geometry network for 3d object detection," CVPR, 2020.
- S. Shi, C. Guo, L. Jiang, Z. Wang, J. Shi, X. Wang, and [66] H. Li, "PV-RCNN: Point-voxel feature set abstraction for 3d object detection," in CVPR, 2020, pp. 10529-10538
- T. Yin, X. Zhou, and P. Krahenbuhl, "Center-based 3d [67] object detection and tracking," in CVPR, 2021.
- L. Fan, Z. Pang, T. Zhang, Y.-X. Wang, H. Zhao, F. Wang, N. Wang, and Z. Zhang, "Embracing single stride 3d object detector with sparse transformer," in *CVPR*, 2022. [68]
- [69] Y. Hu, Z. Ding, R. Ge, W. Shao, L. Huang, K. Li, and Q. Liu, "AFDetV2: Rethinking the necessity of the second stage for object detection from point clouds," AAAI, 2022.
- [70] S. Shi, L. Jiang, J. Deng, Z. Wang, C. Guo, J. Shi, X. Wang, and H. Li, "PV-RCNN++: Point-voxel feature set abstraction with local vector representation for 3d object detection," arXiv preprint arXiv:2102.00463, 2021.
- [71]J. Mao, M. Niu, H. Bai, X. Liang, H. Xu, and C. Xu, "Pyramid R-CNN: Towards better performance and adaptabil-

ity for 3d object detection," in ICCV, 2021.

- [72] X. Chen, S. Shi, B. Zhu, K. C. Cheung, H. Xu, and H. Li, "MPPNet: Multi-frame feature intertwining with proxy points for 3d temporal object detection," arXiv preprint arXiv:2205.05979, 2022.
- S. Vora, A. H. Lang, B. Helou, and O. Beijbom, "Point-[73] Painting: Sequential fusion for 3d object detection," in CVPR, 2020.
- T. Yin, X. Zhou, and P. Krähenbühl, "Multimodal virtual [74] point 3d detection," NeurIPS, 2021.
- Z. Chen, Z. Li, S. Zhang, L. Fang, Q. Jiang, F. Zhao, [75] B. Zhou, and H. Zhao, "AutoAlign: Pixel-instance feature aggregation for multi-modal 3d object detection," arXiv preprint arXiv:2201.06493, 2022.
- [76] X. Bai, Z. Hu, X. Zhu, Q. Huang, Y. Chen, H. Fu, and C.-L. Tai, "TransFusion: Robust lidar-camera fusion for 3d object detection with transformers," in CVPR, 2022.
- Y. Li, A. W. Yu, T. Meng, B. Caine, J. Ngiam, D. Peng, [77] J. Shen, B. Wu, Y. Lu, D. Zhou, Q. V. Le, A. Yuille, and M. Tan, "Deepfusion: Lidar-camera deep fusion for multimodal 3d object detection," in CVPR, 2022.
- [78] Z. Chen, Z. Li, S. Zhang, L. Fang, Q. Jiang, and F. Zhao, "AutoAlignV2: Deformable feature aggregation for dynamic multi-modal 3d object detection," arXiv preprint arXiv:2207.10316, 2022.
- [79] K. He, R. Girshick, and P. Dollár, "Rethinking imagenet pre-training," in ICCV, 2019.
- [80] D. Park, R. Ambrus, V. Guizilini, J. Li, and A. Gaidon, "Is pseudo-lidar needed for monocular 3d object detection?" in ICCV, 2021.
- T. Wang, X. Zhu, J. Pang, and D. Lin, "FCOS3D: Fully [81] convolutional one-stage monocular 3d object detection,' in ICCV, 2021, pp. 913–922.
- Z. Liu, Z. Wu, and R. Tóth, "SMOKE: Single-stage monoc-[82] ular 3d object detection via keypoint estimation," arXiv preprint arXiv:2002.10111, 2020.
- H. Tang, Z. Liu, S. Zhao, Y. Lin, J. Lin, H. Wang, and [83] S. Han, "Searching efficient 3d architectures with sparse point-voxel convolution," in ECCV, 2020.
- [84] Y. Yan, Y. Mao, and B. Li, "Second: Sparsely embedded convolutional detection," Sensors, vol. 18, no. 10, p. 3337, 2018.
- [85] Y. Wang, V. C. Guizilini, T. Zhang, Y. Wang, H. Zhao, and J. Solomon, "Detr3d: 3d object detection from multi-view images via 3d-to-2d queries," in CoRL, 2022.
- [86] Y. Wang, W.-L. Chao, D. Garg, B. Hariharan, M. Campbell, and K. Q. Weinberger, "Pseudo-lidar from visual depth estimation: Bridging the gap in 3d object detection for autonomous driving," in CVPR, 2019.
- Y. You, Y. Wang, W.-L. Chao, D. Garg, G. Pleiss, B. Har-[87] iharan, M. Campbell, and K. Q. Weinberger, "Pseudolidar++: Accurate depth for 3d object detection in autonomous driving," *arXiv preprint arXiv:1906.06310*, 2019. T. Liang, H. Xie, K. Yu, Z. Xia, Z. Lin, Y. Wang, T. Tang,
- [88] B. Wang, and Z. Tang, "BEVFusion: A simple and robust lidar-camera fusion framework," arXiv preprint arXiv:2205.13790, 2022.
- X. Guo, S. Shi, X. Wang, and H. Li, "LIGA-Stereo: Learn-[89] ing lidar geometry aware representations for stereo-based 3d detector," ICCV, 2021.
- [90] H. A. Mallot, H. H. Bülthoff, J. Little, and S. Bohrer, "Inverse perspective mapping simplifies optical flow computation and obstacle detection," Biological cybernetics, vol. 64, no. 3, pp. 177-185, 1991.
- [91] A. M. Andrew, "Multiple view geometry in computer vision," Kybernetes, 2001.
- S. Gong, X. Ye, X. Tan, J. Wang, E. Ding, Y. Zhou, [92] and X. Bai, "GitNet: Geometric prior-based transformation for birds-eye-view segmentation," arXiv preprint arXiv:2204.07733, 2022.

- T. Wang, Q. Lian, C. Zhu, X. Zhu, and W. Zhang, "MV-[93] FCOS3D++: Multi-View camera-only 4d object detection with pretrained monocular backbones," arXiv preprint, 2022
- B. Pan, J. Sun, H. Y. T. Leung, A. Andonian, and B. Zhou, "Cross-view semantic segmentation for sens-[94] ing surroundings," IEEE Robotics and Automation Letters, vol. 5, no. 3, pp. 4867-4873, 2020.
- [95] N. Hendy, C. Sloan, F. Tian, P. Duan, N. Charchut, Y. Xie, C. Wang, and J. Philbin, "Fishing net: Future inference of semantic heatmaps in grids," arXiv preprint arXiv:2006.09917, 2020.
- [96] K. Chitta, A. Prakash, and A. Geiger, "NEAT: Neural attention fields for end-to-end autonomous driving," in *ICCV*, 2021.
- W. Yang, Q. Li, W. Liu, Y. Yu, Y. Ma, S. He, and [97] J. Pan, "Projecting your view attentively: Monocular road scene layout estimation via cross-view transformation," in CVPR, 2021.
- [98] N. Gosala and A. Valada, "Bird's-eye-view panoptic segmentation using monocular frontal view images," IEEE Robotics and Automation Letters, vol. 7, no. 2, pp. 1968-1975, 2022.
- [99] A. Vaswani, N. Shazeer, N. Parmar, J. Uszkoreit, L. Jones, A. N. Gomez, Ł. Kaiser, and I. Polosukhin, "Attention is all you need," in NeurIPS, 2017.
- [100] Z. Tian, C. Shen, H. Chen, and T. He, "FCOS: Fully convolutional one-stage object detection," in ICCV, 2019.
- [101] R. Girshick, "Fast R-CNN," in ICCV, 2015.
- [102] B. Xu and Z. Chen, "Multi-level fusion based 3d object detection from monocular images," in CVPR, 2018.
- [103] M. H. Ng, K. Radia, J. Chen, D. Wang, I. Gog, and J. E. Gonzalez, "BEV-Seg: Bird's eye view semantic segmentation using geometry and semantic point cloud," arXiv preprint arXiv:2006.11436, 2020.
- [104] C. R. Qi, H. Su, K. Mo, and L. J. Guibas, "PointNet: Deep learning on point sets for 3d classification and segmentation," in CVPR, 2017.
- [105] C. R. Qi, L. Yi, H. Su, and L. J. Guibas, "PointNet++: Deep hierarchical feature learning on point sets in a metric space," in NeurIPS, 2017.
- [106] C. He, H. Zeng, J. Huang, X.-S. Hua, and L. Zhang, "Structure aware single-stage 3d object detection from point cloud," in CVPR, 2020.
- [107] J. Mao, Y. Xue, M. Niu, H. Bai, J. Feng, X. Liang, H. Xu, and C. Xu, "Voxel transformer for 3d object detection," in ICCV, 2021.
- [108] J. Deng, S. Shi, P. Li, W. Zhou, Y. Zhang, and H. Li, 'Voxel R-CNN: Towards high performance voxel-based 3d object detection," in AAAI, 2021.
- [109] Y. Wang and J. M. Solomon, "Object dgcnn: 3d object detection using dynamic graphs," in NeurIPS, M. Ranzato, A. Beygelzimer, Y. Dauphin, P. Liang, and J. W. Vaughan, Eds., 2021.
- [110] X. Chen, H. Ma, J. Wan, B. Li, and T. Xia, "Multi-view 3d object detection network for autonomous driving," in CVPR, 2017.
- [111] B. Yang, W. Luo, and R. Urtasun, "PIXOR: Real-time 3d object detection from point clouds," in *CVPR*, 2018. [112] B. Yang, M. Liang, and R. Urtasun, "Hdnet: Exploiting hd
- maps for 3d object detection," in CoRL, 2018.
- Beltrán, C. Guindel, F. M. Moreno, D. Cruzado, [113] J. F. García, and A. De La Escalera, "BirdNet: A 3d object detection framework from lidar information," in International Conference on Intelligent Transportation Systems, 2018.
- [114] Y. Zeng, Y. Hu, S. Liu, J. Ye, Y. Han, X. Li, and N. Sun, "Rt3d: Real-time 3-d vehicle detection in lidar point cloud for autonomous driving," IEEE Robotics and Automation Letters, vol. 3, no. 4, pp. 3434-3440, 2018.
- [115] W. Ali, S. Abdelkarim, M. Zidan, M. Zahran, and

A. El Sallab, "Yolo3d: End-to-end real-time 3d oriented object bounding box detection from lidar point cloud," in *European Conference on Computer Vision Workshops*, 2018.

- [116] M. Simony, S. Milzy, K. Amendey, and H.-M. Gross, "Complex-YOLO: An euler-region-proposal for real-time 3d object detection on point clouds," in *European Conference on Computer Vision Workshops*, 2018.
- [117] K. He, X. Zhang, S. Ren, and J. Sun, "Deep residual learning for image recognition," in *CVPR*, 2016.
- [118] B. Graham, "Spatially-sparse convolutional neural networks," arXiv preprint arXiv:1409.6070, 2014.
- [119] C. Choy, J. Gwak, and S. Savarese, "4d spatio-temporal convnets: Minkowski convolutional neural networks," in *CVPR*, 2019.
- [120] C. R. Qi, O. Litany, K. He, and L. J. Guibas, "Deep hough voting for 3d object detection in point clouds," in *ICCV*, 2019.
- [121] X. Pan, Z. Xia, S. Song, L. E. Li, and G. Huang, "3d object detection with pointformer," in CVPR, 2021.
- [122] H. Mallot, H. Bülthoff, J. Little, and S. Bohrer, "Inverse perspective mapping simplifies optical flow computation and obstacle detection," *Biological Cybernetics*, vol. 64, no. 3, pp. 177–185, 1991.
- [123] Y. Li, Y. Chen, X. Qi, Z. Li, J. Sun, and J. Jia, "Unifying voxel-based representation with transformer for 3d object detection," arXiv preprint arXiv:2206.00630, 2022.
- [124] C. Wang, C. Ma, M. Zhu, and X. Yang, "PointAugmenting: Cross-modal augmentation for 3d object detection," in CVPR, 2021.
- [125] A. Laddha, S. Gautam, S. Palombo, S. Pandey, and C. Vallespi-Gonzalez, "MVFuseNet: Improving end-toend object detection and motion forecasting through multi-view fusion of lidar data," in CVPR Workshops, 2021.
- [126] Z. Qin, J. Chen, C. Chen, X. Chen, and X. Li, "UniFormer: Unified multi-view fusion transformer for spatial-temporal representation in bird's-eye-view," arXiv preprint arXiv:2207.08536, 2022.
- [127] (2022) Horizon Algorithms . [Online]. Available: https: //en.horizon.ai/products/applications-algorithms/
- [128] (2022) PhiGent: Technical Roadmap . [Online]. Available: https://43.132.128.84/coreTechnology
- [129] (2020) CES 2020 by Mobileye . [Online]. Available: https://youtu.be/HPWGFzqd7pI
- [130] (2022) HAOMO AI DAY . [Online]. Available: https: //www.bilibili.com/video/BV1Wr4y1H7W7
- [131] I. Radosavovic, R. P. Kosaraju, R. Girshick, K. He, and P. Dollár, "Designing network design spaces," in CVPR, 2020.
- [132] T.-Y. Lin, P. Dollár, R. B. Girshick, K. He, B. Hariharan, and S. J. Belongie, "Feature pyramid networks for object detection," CVPR, 2017.
- [133] M. Tan, R. Pang, and Q. V. Le, "EfficientDet: Scalable and efficient object detection," in *CVPR*, 2020.
- [134] T. Zhou, M. Brown, N. Snavely, and D. G. Lowe, "Unsupervised learning of depth and ego-motion from video," in CVPR, 2017.
- [135] A. Gordon, H. Li, R. Jonschkowski, and A. Angelova, "Depth from videos in the wild: Unsupervised monocular depth learning from unknown cameras," in *ICCV*, 2019.
- [136] Z. Liu, Y. Lin, Y. Cao, H. Hu, Y. Wei, Z. Zhang, S. Lin, and B. Guo, "Swin transformer: Hierarchical vision transformer using shifted windows," in *ICCV*, 2021.
- [137] H. Law and J. Deng, "Cornernet: Detecting objects as paired keypoints," in *ECCV*, 2018.
- [138] X. Zhu, W. Su, L. Lu, B. Li, X. Wang, and J. Dai, "Deformable detr: Deformable transformers for end-to-end object detection," in *ICLR*, 2020.
- [139] J. Li, Y. Liu, X. Yuan, C. Zhao, R. Siegwart, I. Reid,

and C. Cadena, "Depth based semantic scene completion with position importance aware loss," *IEEE Robotics and Automation Letters*, vol. 5, no. 1, pp. 219–226, 2019.

- [140] M. Berman, A. R. Triki, and M. B. Blaschko, "The lovászsoftmax loss: A tractable surrogate for the optimization of the intersection-over-union measure in neural networks," in CVPR, 2018.
- [141] X. Chen, K. Kundu, Z. Zhang, H. Ma, S. Fidler, and R. Urtasun, "Monocular 3d object detection for autonomous driving," in CVPR, 2016.
- [142] A. Mousavian, D. Anguelov, J. Flynn, and J. Kosecka, "3d bounding box estimation using deep learning and geometry," in CVPR, 2017.
- [143] A. Kundu, Y. Li, and J. M. Rehg, "3D-RCNN: Instancelevel 3d object reconstruction via render-and-compare," in CVPR, 2018.
- [144] X. Zhou, D. Wang, and P. Krähenbühl, "Objects as points," *arXiv preprint arXiv:1904.07850*, 2019.
- [145] G. Brazil and X. Liu, "M3D-RPN: Monocular 3d region proposal network for object detection," in *ICCV*, 2019.
- [146] J. Ku, A. D. Pon, and S. L. Waslander, "Monocular 3d object detection leveraging accurate proposals and shape reconstruction," in *CVPR*, 2019.
 [147] F. Manhardt, W. Kehl, and A. Gaidon, "ROI-10D: Monoc-
- [147] F. Manhardt, W. Kehl, and A. Gaidon, "ROI-10D: Monocular lifting of 2d detection to 6d pose and metric shape," in CVPR, 2019.
- [148] S. Shi, X. Wang, and H. Li, "PointRCNN: 3d object proposal generation and detection from point cloud," in *CVPR*, 2019.
- [149] S. Shi, Z. Wang, J. Shi, X. Wang, and H. Li, "From points to parts: 3d object detection from point cloud with partaware and part-aggregation network," *IEEE transactions* on pattern analysis and machine intelligence, vol. 43, no. 8, pp. 2647–2664, 2020.
- [150] Z. Zhang, B. Sun, H. Yang, and Q. Huang, "H3DNet: 3d object detection using hybrid geometric primitives," in ECCV, 2020.
- [151] B. Cheng, L. Sheng, S. Shi, M. Yang, and D. Xu, "Backtracing representative points for voting-based 3d object detection in point clouds," in CVPR, 2021.
- [152] Z. Liu, Z. Zhang, Y. Cao, H. Hu, and X. Tong, "Group-free 3d object detection via transformers," in *ICCV*, 2021.
- [153] H. Wang, S. Shi, Z. Yang, R. Fang, Q. Qian, H. Li, B. Schiele, and L. Wang, "RBGNet: Ray-based grouping for 3d object detection," in CVPR, 2022.
- [154] Z. Yang, Y. Sun, S. Liu, and J. Jia, "3DSSD: Point-based 3d single stage object detector," in CVPR, 2020.
- [155] Y. Xu, T. Fan, M. Xu, L. Zeng, and Y. Qiao, "SpiderCNN: Deep learning on point sets with parameterized convolutional filters," in ECCV, 2018.
- [156] Y. Wang, Y. Sun, Z. Liu, S. E. Sarma, M. M. Bronstein, and J. M. Solomon, "Dynamic graph cnn for learning on point clouds," ACM Transactions On Graphics, vol. 38, no. 5, pp. 1–12, 2019.
- [157] Y. Li, R. Bu, M. Sun, W. Wu, X. Di, and B. Chen, "PointCNN: Convolution on x-transformed points," in *NeurIPS*, 2018.
- [158] H. Thomas, C. R. Qi, J.-E. Deschaud, B. Marcotegui, F. Goulette, and L. J. Guibas, "KPConv: Flexible and deformable convolution for point clouds," in *ICCV*, 2019.
- [159] H. Zhao, L. Jiang, J. Jia, P. H. Torr, and V. Koltun, "Point transformer," in *ICCV*, 2021.
- [160] Q. Hu, B. Yang, L. Xie, S. Rosa, Y. Guo, Z. Wang, A. Trigoni, and A. Markham, "RandLA-Net: Efficient semantic segmentation of large-scale point clouds," CVPR, 2020.
- [161] Y. Zhang, Z. Zhou, P. David, X. Yue, Z. Xi, B. Gong, and H. Foroosh, "PolarNet: An improved grid representation for online lidar point clouds semantic segmentation," in *CVPR*, 2020.

- [162] X. Zhu, H. Zhou, T. Wang, F. Hong, Y. Ma, W. Li, H. Li, and D. Lin, "Cylindrical and asymmetrical 3d convolution networks for lidar segmentation," in *CVPR*, 2021.
- [163] R. Cheng, R. Razani, E. Taghavi, E. Li, and B. Liu, "(AF)2-S3Net: Attentive feature fusion with adaptive feature selection for sparse semantic segmentation network," in *CVPR*, 2021.
- [164] M. Gerdzhev, R. Razani, E. Taghavi, and L. Bingbing, "TORNADO-Net: multiview total variation semantic segmentation with diamond inception module," in *ICRA*, 2021.
- [165] V. E. Liong, T. N. T. Nguyen, S. Widjaja, D. Sharma, and Z. J. Chong, "AMVNet: Assertion-based multi-view fusion network for lidar semantic segmentation," arXiv preprint arXiv:2012.04934, 2020.
- [166] M. Ye, S. Xu, T. Cao, and Q. Chen, "DRINet: A dualrepresentation iterative learning network for point cloud segmentation," in *ICCV*, 2021.
- [167] M. Ye, R. Wan, S. Xu, T. Cao, and Q. Chen, "Drinet++: Efficient voxel-as-point point cloud segmentation," arXiv preprint arXiv:2111.08318, 2021.
- [168] J. Xu, R. Zhang, J. Dou, Y. Zhu, J. Sun, and S. Pu, "RPVNet: A deep and efficient range-point-voxel fusion network for lidar point cloud segmentation," in *ICCV*, 2021.
- [169] K. Genova, X. Yin, A. Kundu, C. Pantofaru, F. Cole, A. Sud, B. Brewington, B. Shucker, and T. Funkhouser, "Learning 3d semantic segmentation with only 2d image supervision," in *International Conference on 3D Vision*, 2021.
- [170] X. Yan, J. Gao, C. Zheng, C. Zheng, R. Zhang, S. Cui, and Z. Li, "2DPASS: 2d priors assisted semantic segmentation on lidar point clouds," arXiv preprint arXiv:2207.04397, 2022.
- [171] V. A. Sindagi, Y. Zhou, and O. Tuzel, "MVX-Net: Multimodal voxelnet for 3d object detection," in *ICRA*, 2019.
- [172] M. Liang, B. Yang, Y. Chen, R. Hu, and R. Urtasun, "Multi-task multi-sensor fusion for 3d object detection," in CVPR, 2019.
- [173] M. Liang, B. Yang, S. Wang, and R. Urtasun, "Deep continuous fusion for multi-sensor 3d object detection," in ECCV, 2018.
- [174] R. Nabati and H. Qi, "CenterFusion: Center-based radar and camera fusion for 3d object detection," in *Proceedings* of the IEEE/CVF Winter Conference on Applications of Computer Vision, 2021.
- [175] X. Chen, T. Zhang, Y. Wang, Y. Wang, and H. Zhao, "Futr3d: A unified sensor fusion framework for 3d detection," arXiv preprint arXiv:2203.10642, 2022.
- [176] Z. Yang, J. Chen, Z. Miao, W. Li, X. Zhu, and L. Zhang, "DeepInteraction: 3d object detection via modality interaction," arXiv preprint arXiv:2208.11112, 2020.
- [177] C. R. Qi, W. Liu, C. Wu, H. Su, and L. J. Guibas, "Frustum pointnets for 3d object detection from rgb-d data," in *CVPR*, 2018.
- [178] J. Ku, M. Mozifian, J. Lee, A. Harakeh, and S. L. Waslander, "Joint 3d proposal generation and object detection from view aggregation," in *IROS*, 2018.
- [179] S. Pang, D. Morris, and H. Radha, "CLOCs: Camera-lidar object candidates fusion for 3d object detection," in *IROS*, 2020.
- [180] J. Philion, A. Kar, and S. Fidler, "Learning to evaluate perception models using planner-centric metrics," in CVPR, 2020.
- [181] (2022) ViDAR Forward Visual Perception for Advanced Self-Driving . [Online]. Available: https://43.132.128.84/ productions/visualRadar
- [182] N. Carion, F. Massa, G. Synnaeve, N. Usunier, A. Kirillov, and S. Zagoruyko, "End-to-end object detection with transformers," in ECCV, 2020.

[183] X. Zhang, F. Wan, C. Liu, R. Ji, and Q. Ye, "Freeanchor: Learning to match anchors for visual object detection," in *NeurIPS*, 2019.

19

- [184] F. Li, H. Zhang, S. Liu, J. Guo, L. M. Ni, and L. Zhang, "Dn-detr: Accelerate detr training by introducing query denoising," in CVPR, 2022.
- [185] D. Meng, X. Chen, Z. Fan, G. Zeng, H. Li, Y. Yuan, L. Sun, and J. Wang, "Conditional detr for fast training convergence," in *ICCV*, 2021.
- [186] R. Solovyev, W. Wang, and T. Gabruseva, "Weighted boxes fusion: Ensembling boxes from different object detection models," *Image and Vision Computing*, vol. 107, pp. 104–117, 2021.
- [187] Y. Liu, G. Song, Y. Zang, Y. Gao, E. Xie, J. Yan, C. C. Loy, and X. Wang, "1st place solutions for openimage2019–object detection and instance segmentation," arXiv preprint arXiv:2003.07557, 2020.
- [188] X. Wang, R. Zhang, T. Kong, L. Li, and C. Shen, "SOLOv2: Dynamic and fast instance segmentation," *NeurIPS*, 2020.
- [189] "Neural network intelligence." [Online]. Available: https://github.com/microsoft/nni
- [190] Y. Zhou, Y. He, H. Zhu, C. Wang, H. Li, and Q. Jiang, "Monocular 3d object detection: An extrinsic parameter free approach," in *CVPR*, 2021.
- [191] R. Bommasani, D. A. Hudson, E. Adeli, R. Altman, S. Arora, S. von Arx, M. S. Bernstein, J. Bohg, A. Bosselut, E. Brunskill, E. Brynjolfsson, S. Buch, D. Card, R. Castellon, N. Chatterji, A. Chen, and et al., "On the opportunities and risks of foundation models," *arXiv preprint arXiv:2108.07258*, 2021.
- [192] T. Brown, B. Mann, N. Ryder, M. Subbiah, J. D. Kaplan, P. Dhariwal, A. Neelakantan, P. Shyam, G. Sastry, A. Askell, S. Agarwal, A. Herbert-Voss, G. Krueger, T. Henighan, R. Child, A. Ramesh, D. Ziegler, J. Wu, C. Winter, C. Hesse, M. Chen, E. Sigler, M. Litwin, S. Gray, B. Chess, J. Clark, C. Berner, S. McCandlish, A. Radford, I. Sutskever, and D. Amodei, "Language models are fewshot learners," in *NeurIPS*, 2020.
- [193] P. Wang, A. Yang, R. Men, J. Lin, S. Bai, Z. Li, J. Ma, C. Zhou, J. Zhou, and H. Yang, "OFA: Unifying architectures, tasks, and modalities through a simple sequenceto-sequence learning framework," in *ICML*, 2022.
- [194] J. Zhu, X. Zhu, W. Wang, X. Wang, H. Li, X. Wang, and J. Dai, "Uni-Perceiver-MoE: Learning sparse generalist models with conditional moes," arXiv preprint arXiv:2206.04674, 2022.
- [195] S. Reed, K. Zolna, E. Parisotto, S. G. Colmenarejo, A. Novikov, G. Barth-Maron, M. Gimenez, Y. Sulsky, J. Kay, J. T. Springenberg, T. Eccles, J. Bruce, A. Razavi, A. Edwards, N. Heess, Y. Chen, R. Hadsell, O. Vinyals, M. Bordbar, and N. de Freitas, "A generalist agent," arXiv preprint arXiv:2205.06175, 2022.

Hongyang Li (S'13-M'20-SM'23) received PhD from The Chinese University of Hong Kong in 2019. He is currently a Research Scientist at OpenDriveLab, Shanghai AI Lab. His expertise focuses on perception and cognition, end-to-end autonomous driving and foundation model. He is also affiliated with Shanghai Jiao Tong University. He serves as Area Chair for top-tiered conferences multiple times, including CVPR, NeurIPS. He won as PI the CVPR 2023 Best Paper Award, and proposed BEVFormer.

Chonghao Sima received the B.E. in Computer Science from Huazhong University of Science and Technology in 2019. He is currently a Researcher at OpenDriveLab, Shanghai Al Lab and a Ph.D. candidate at The University of Hong Kong. His research interests include autonomous driving, computer vision and foundation model. He was an Outstanding Reviewer at CVPR 2023. He is the core author of a few popular work, including BEVFormer, OccNet, etc. He won the First Place at Waymo Challenge 2022.

Jifeng Dai is an Associate Professor at Department of Electronic Engineering of Tsinghua University. His current research focus is on deep learning for high-level vision. Prior to that, he was an Executive Research Director at SenseTime Research, headed by Professor Xiaogang Wang, between 2019 and 2022. He was a Principle Research Manager in Visual Computing Group at Microsoft Research Asia (MSRA) between 2014 and 2019, headed by Dr. Jian Sun. He got Ph.D. degree from the Department of Automation, Tsinghua University in 2014, under the supervison of Professor Jie Zhou.

Wenhai Wang is a post-doctoral fellow at the Chinese University of Hong Kong. He obtained the Ph.D. degree from Nanjing University. He was a research scientist at the Shanghai Al Laboratory. His main research interests include foundation models, object detection/segmentation, autonomous driving perception, and optical character recognition.

Lewei Lu received the M.S in Computer Science from SCUT-MSRA joint-training program in 2017. He is currently a Researcher at Sense-Time. He was a Researcher at Microsoft Research Asia between 2017 and 2019. His research interests focus on high-level vision and multi-modal learning, foundation model.

Huijie Wang received the B.Sc. in Computer Science from Karlsruhe Institute of Technology in 2019, and the M.Sc. in Computer Science from Technical University of Munich in 2022. He is currently a Researcher at OpenDriveLab, Shanghai Al Lab. His research interests include autonomous driving and computer vision.

Jia Zeng received received the B.E. from Central South University in 2017 and the Ph.D. degree from Shanghai Jiao Tong University in 2023. He is currently a researcher at OpenDriveLab, Shanghai AI Laboratory. His reseach interests lie in computer vision and autonomous driving.

Zhiqi Li received the B.E. in Computer Science from Nanjing University in 2020. He is currently a Ph.D. candidate at Nanjing University. He is also a research intern at Shanghai AI lab. His research interests include autonomous driving perception and computer version. He won Frist Place at Waymo Open Dataset Challenge 2022 and the Best Champion at the Occupancy Predcition Task of Autonomous Driving Challenge at CVPR 2023.

Jiazhi Yang received the B.E. in Computer Science from Sichuan University in 2022. He is currently a Researcher at OpenDriveLab, Shanghai AI Lab. His research interests include autonomous driving and visual intelligence. He is the first author of UniAD that won Best Paper at CVPR 2023. He won the First Place at Waymo Challenge 2022.

Hanming Deng received the M.S in Computer Science from Shanghai Jiaotong Univercity in 2020. He is currently a Researcher at Sensetime. His research interests focus on perception and planning in autonomous driving. He won the First Place at Waymo Challenge 2022.

Hao Tian received the B.E. in Electronic Information from Huazhong University of Science and Technology in 2018 and M.S in Mathmatic from Uni-Heidelberg in 2022. He is currently a Researcher at Sensetime. His research interests include autonomous driving, multi modal foundation model.

Enze Xie received the B.S. degree from the Nanjing University of Aeronautics and Astronautics, Nanjing, China, in 2016, and the M.S. degree from Tongji University, Shanghai, China, in 2019. He is currently working toward the Ph.D. degree with the Department of Computer Science, The University of Hong Kong, Hong Kong., His main research interests include object detection in 2-D and 3-D and transformers.

Jiangwei Xie is a researcher of the Fundamental Vision group in Sensetime. He received his M.S. degree in computer science from the ShanghaiTech University in 2022. His current research interest lies in autonomous driving.

Li Chen received the B.E. in Mechanical Engineering from Shanghai Jiao Tong University in 2019, and the M.S. in Robotics from University of Michigan, Ann Arbor, USA in 2020. He is currently a Researcher at OpenDriveLab, Shanghai Al Lab. His research interests include autonomous driving and computer vision. He is a Recipient of WAIC Yunfan Award, Outstanding Reviewer at CVPR 2023 and the first author of UniAD that won Best Paper at CVPR 2023.

20

Tianyu Li received a Master's degree from Beihang University and is currently pursuing a Ph.D. at Fudan University. Additionally, he serves as an intern at OpenDriveLab, Shanghai AI Laboratory. His primary research interests revolve around autonomous driving and object detection.

Yang Li received a Master's degree from Donghua University and is currently a researcher at OpenDriveLab, Shanghai Al Lab. His research interests include data engine and computer vision.

Yulu Gao is a PhD student from Computer Science and Engineering, Beihang University. He received the Bachelor degree from Beihang University. His research interests include object detection and visual tracking.

Xiaosong Jia is currently a PhD student at Department of Computer Science and Engineering, Shanghai Jiao Tong University (SJTU), Shanghai. Before that, he earned B.E. in IEEE Honor class at SJTU. His research interests include autonomous driving and machine learning, with (co-) first-authored papers published in TPAMI, CVPR, ICCV, NeurIPS, RAL, etc.

Si Liu is a Professor in Beihang University. She received Ph.D. degree from Institute of Automation, Chinese Academy of Sciences. She has been Research Assistant and Postdoc in National University of Singapore. She was a visiting scholar of Microsoft Research Asia. She has published over 40 cuttingedge papers on image editing and segmentation on TPAMI, IJCV, CVPR, ECCV and ICCV. She was the recipient of Best Paper of ACM MM 2013 and 2021, Best demo award of ACM MM 2012. She servers as an area chair of ICCV 2019, CVPR 2020 and ECCV 2020, SPC of IJCAI 2019 and AAAI 2019.

Jianping Shi (Member, IEEE) received the B.Eng. degree from Zhejiang University in 2011 and the Ph.D. degree in Computer Science and Engineering Department, Chinese University of Hong Kong, in 2015, under the supervision of Prof. Jiaya Jia. She is currently an Executive Research Director with SenseTime. Her team works on developing algorithms for autonomous driving, scene understanding, and remote sensing. She has served regularly on the organization committees for numerous conferences, such as the Area Chair of CVPR and ICCV.

Dahua Lin received the B.Eng. degree from the University of Science and Technology of China, Hefei, China, in 2004, the M. Phil. degree from The Chinese University of Hong Kong, Hong Kong, in 2006, and the Ph.D. degree from the Massachusetts Institute of Technology, Cambridge, MA, USA, in 2012. From 2012 to 2014, he was a Research Assistant Professor with Toyota Technological Institute at Chicago, Chicago, IL, USA. He is currently an Associate Professor with the Department of Information Engineering, The Chinese University of Hong Kong (CUHK), and the Director of CUHK-SenseTime Joint Laboratory. His research interests include computer vision and machine learning.

Yu Qiao (Senior Member, IEEE) is a professor with Shanghai AI Laboratory and the Shenzhen Institutes of Advanced Technology (SIAT), Chinese Academy of Science. His research interests include computer vision, deep learning, and bioinformation. He has published more than 300 papers in IEEE TPAMI, IJCV, IEEE TIP, CVPR, ICCV etc. His Hindex is 72, with 42,700 citations in Google scholar. He is a recipient of the distinguished paper award in AAAI 2021. His group achieved the first runner-up at the ImageNet Large Scale Visual Recognition Challenge 2015 in scene recognition, and the winner at the ActivityNet Large Scale Activity Recognition Challenge 2016 in video classification.